## **Technical Document RA19010**

## Part 2 — Technical Requirements



Application under the Agricultural Operation Practices Act for a confined feeding operation, manure collection area and/or manure storage facility(ies)

NRCB USE ONLY		Application numb	per	Lega	I land descripti	on
X Approval □ Registration □ Amendment	Authorization	RA19010		NE 27-	29-26 W4N	Λ
APPLICATION DISCLOSUR	RE					
This information is collected under the provisions of the <i>Freedom of Informa</i> written request that certain sections	ation and Protection of					
Any construction prior to obtain prosecution.	ng an NRCB permit	is an offence and is s	subject to e	nforcemen	nt action, incl	uding
, the applicant, or applicant's agent provided in this application is true to			above, and I	acknowledg	ge that the info	rmation
April 15, 2019		- Stone	772	<u>e</u> _		
Date of signing		Signature	•			
Korova Feeders Ltd.		Dougla	as Price			
Corporate name (if applicable)		Print nam	ne			
Proposed facilities. List all propo a an existing facility (attach addition Proposed manure collection areas	sed confined feeding anal pages if needed)		their measu	Dimension		n addition t
Using existing facilities (as	described below		umbers			
from 16,000 head finisher l	peef feedlot to 32	2,000 head finishe	er feedlot	(*)		
Rolled compacted concrete	e (RCC) will be a	pplied to existing	liner.			
(*) On July 17, 2019, the applican	t requested to lower	the animal numbers th	ney are appl	ying for to 2	20,600 beef fir	nishers.
Existing facilities. List ALL exist	ing confined feeding c	operation facilities and t	heir measur	ements (use	e additional pa	ges if need
Existing barns, manure collection a	areas & manure stora	ge facility	Dimension	is (m)	NRCB USI	ONLY
Pens (45 large and 18 sma	all for ship, receiv	ve, and hospital)	490m x	625m		Verified
Catch Basin (circular dime	nsion)		367.62m	x55.44m	1×5.75m	Verified
Processing Facility			45m x 3	4m	TANK THE	Verified
Reference County Permit	#'s 2189-00, 187	9-98, 1939-98				
Entire feedlot dimension in	cluding feedlot,	catch basin&barn	583m x	646m	of the same	
HARRY STREET,	AND DESCRIPTION OF THE PROPERTY OF THE PROPERT	under Kneehill Coun	THE RESIDENCE OF THE PARTY OF T	HITTOMAN PROPERTY AND ADDRESS.		8, 1939-9
Last updated: 08 Jan 18					Page	XXXXX

**NRCB USE ONLY** 

Page 1 of 44



Application under the Agricultural Operation Practices Act for a confined feeding operation, manure collection area and/or manure storage facility(ies)

If a new facility is replacing	an old facility	what will be done with	the old facility as	nd when?
--------------------------------	-----------------	------------------------	---------------------	----------

₩ N/A

Proposed construction completion date:	November 2022
2	

#### Additional information:

Last updated: 08 Jan 18

We hope to start placing Rolled Compacted Concrete (RCC) on the existing pen liner May-October 2019. We only expect to complete 10-20 pens each year. RCC needs to be placed during dry summer months - so it is dependent on weather how many pens we will be able to complete each year. We will not be harming the existing liner but will add clay to pens where needed to get the appropriate grade for drainage before applying the RCC. The RCC will be placed on all large pens at 65% of the pen on top of the existing liner. The remaining 35% of pen will be clay compacted for the bedding pack.

See website below to watch a video on how the RCC will be placed in pens: https://concretegenius.ca/concrete-products/feedlot-compacted-concrete/

Livestock Numbers: (include all livestock)

Note: Livestock numbers in this table will be used wh	en processing the applicati	on)	
Livestock type/ category	Existing number	Change in number (if applicable)	Total
Finisher beef cattle	16000	16000 4,600	32000 20,600 <sup>(*</sup>
AO Comment: In order to meet the mi		-	
residences, on July 17, 2019, the appart applying for to 20,600 beef finishers.	licant requested to I	ower the animal nu	mbers they are
applying for to 20,000 bool illimited.			

	Page XXXXXX
NRCB USE ONLY	Page 2 of 44



Application under the Agricultural Operation Practices Act for a confined feeding operation, manure collection area and/or manure storage facility(ies)

#### DECLARATION AND ACKNOWLEDGMENT OF APPLICANT CONCERNING WATER ACT LICENCE

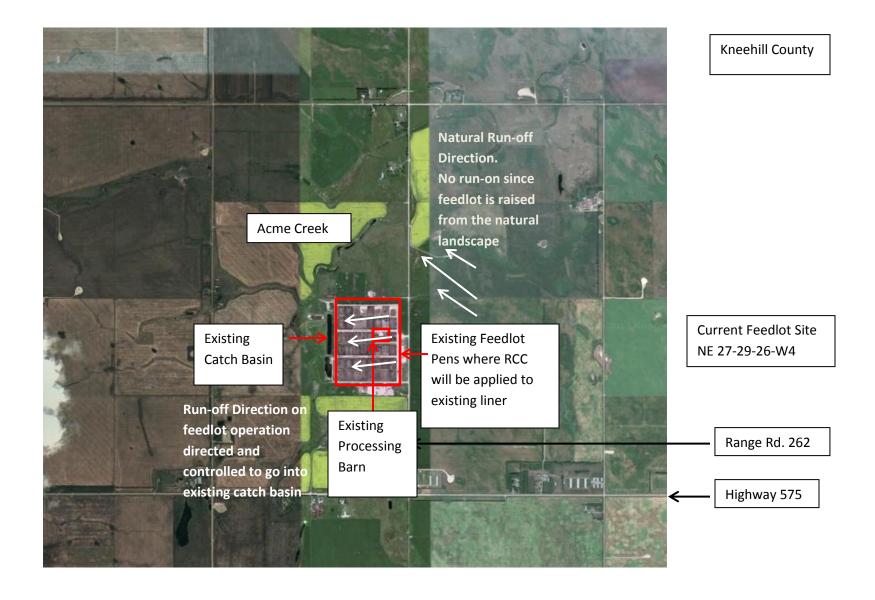
issued by Alberta Environment and Parks (AEP) for a confined feeding operation (CFO)

Date and sign (or check) one of the following four options

OPTI	ON 1:	Applying	through the I	NRCB for both the AOPA pe	rmit and the Water Act licence
				ation coupled to my AOPA pe	
Signa	d thic	day	of	, 20	
Signe	u tilis	uay	,	, 20	Signature of Applicant or Agent
OPTI	ON 2:	Processi	ng the AOPA p	ermit and Water Act licens	e separately
1.	I (we)	acknowle		will need a new water licence	e from AEP under the Water Act for the development or activity
		request the	nat the NRCB pr	ocess the AOPA application in	dependently of AEP's processing of the CFO's application for a
					plication is granted by the NRCB, the NRCB's decision will not be ility for a water licence under the Water Act.
	absend	ce of a Wa	ter Act licence v	vill <b>not</b> be relevant to AEP's o	the the CFO with livestock pursuant to an AOPA permit in the consideration of whether to grant the Water Act licence application.
	applica being	ation is de	nied or if the op o de-populate th	eration of the CFO is otherwis	epulating will be at the CFO's sole risk if the Water Act licence e deemed to be in violation of the Water Act. This risk includes r construction, or to remove "works" or "undertakings" (as defined
				) acknowledge that the CFO is	s located in the South Saskatchewan River Basin and that,
	pursua	int to the	Bow, Oldman ar		Basin Water Allocation Order [Alta. Reg. 171/2007], this basin is
Signe	d this	15 day	of April	20 19	Jong Tee
Signe	u uns	uay	01		Signature of Applicant or Agent
		AOPA app	of	, 20	
1					Signature of Applicant or Agent
<ol> <li>2.</li> <li>3.</li> <li>4.</li> <li>5.</li> <li>6.</li> </ol>	At this activit If a net process In ma conside I (we) in the applic I (we) applic being in the CHEC pursu current I (we) applic the CHEC pursu current I (we) applic the CHEC pursu current I (we) applic the CHEC pursu current I (we) applicate the I (we) applicat	s time, I (not y propose we Water assing of the king this relevant of the street by A acknowled absence of action, if a acknowled ation, if a acknowled ation is derequired to Water Active K IF RELICANT to the onthy closed	we) do not know d in this AOPA a Act licence is neie CFO's applicate equest, I (we) represented that any cooff a Water Act licence water licence that any suried or if the open de-populate that any suried expensed that any suried expensed that any suried or if the open de-populate that any suried expensed that any suried expensed that any suried expensed that any suried expensed to de-populate that are suried to new surface.	whether a new water licence pplication. eded, I (we) request that the ion for a water licence. ecognize that, if this AOPA ap or enhancing the CFO's eligible instruction or actions to populate the will not be relevant to a ce is needed. The construction or livestock in the CFO and/or to cease further the CFO and/or to cease further the cease further the cease for the cease further the ce	is needed from AEP under the Water Act for the development or NRCB process the AOPA application independently of AEP's plication is granted by the NRCB, the NRCB's decision will not be polity for a water licence under the Water Act. The the CFO with additional livestock pursuant to an AOPA permit AEP's consideration of whether to grant my Water Act licence are deemed to be in violation of the Water Act. This risk includes the construction, or to remove "works" or "undertakings" (as defined as located in the South Saskatchewan River Basin and that, as Basin Water Allocation Order [Alta. Reg. 171/2007], this basin is
Last	t update	ed: 08 Jan	18		Page XXXXX
				NRCB U	SE ONLY Page 3 of 44

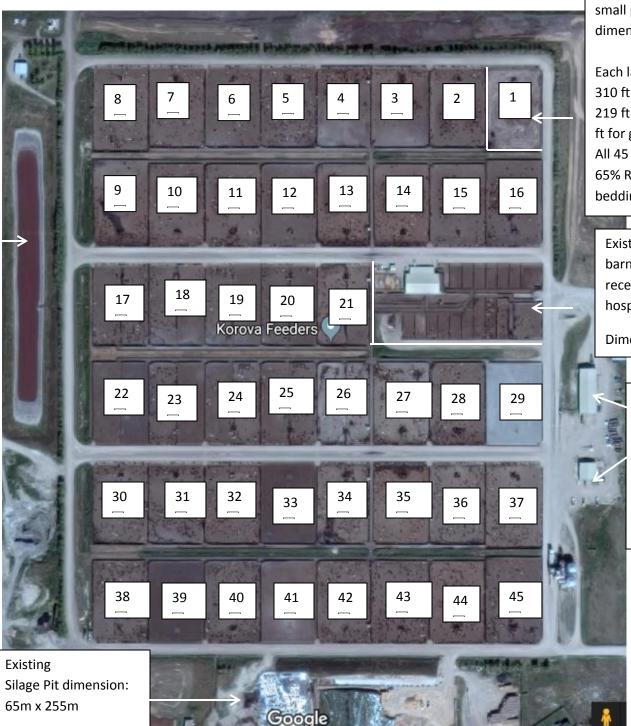
### Site Plan





#### Site Plan

Existing Catch Basin Circular dimension: 367.62m Length 55.44m Width 5.75m Depth



45 Existing Large and small pens total dimension: 490m x 625m

Each large pen is:
310 ft to back of pen.
219 ft along bunk less 19
ft for gate (200ft of bunk).
All 45 large pens will have
65% RCC and 35% clay for bedding pack.

Existing Office, Processing barn and 18 small pens for receiving, shipping & hospital.

Dimension: 310ft by 657ft

Existing

Storage Shop dimension: 18m x 50m

Mechanic shop dimension: 18mx18m

Page 5 of 44

RA19010 TD Page 5 of 47

### Site Plan

Existing pen - design for RCC and Clay bedding pack;

210 ft Bunk + 19 ft Gate 65% of pen will be RCC around bedding pack 310 ft Bunk + 19 ft Gate 35 % of pen will be clay compacted for bedding pack

Page 6 of 44



Application under the Agricultural Operation Practices Act for a confined feeding operation, manure collection area and/or manure storage facility(ies)

GENERAL WATER INFORMATION – EXISTING Use the existing manure storage facility that is close		andrew and and the control of the	NRCB USE ONLY		
со	mmon body of water or water well	that is clos	sest to a	Comments	Meets regulations
Wh ma	at is the elevation of the floor of the lowest nure storage or collection facility above the 5 year flood plain or the highest known flood el?	<u>&gt;1(m)</u>	Estimated From records	>1m	✓ YES □ NO □YES with exemption
Spi a.	rings, wells, and surface water information How many springs are within 100 m of manur facilities or manure collection areas?		0	None observed during site visits	YES NO
b.	How many water wells are within 100 m of the storage facilities or manure collection areas?	e manure	0	There are no water wells within 100m of the CFO facilities	YES NO
c.	What is the shortest distance from an manure storage facility to a surface water body? (ie, la slough, seasonal, etc.)		100m	Acme Creek is located 50m west of the catch basin	YES NO
Gro	oundwater information		☑Estimated		
a.	What is the depth to bedrock?	<u>&gt;6</u> _(m)	☐ Measured ☐ Drilling reports	N/A	
c.	What is the shallowest depth to the uppermost groundwater resource?	>7(m)	☑Estimated ☐Measured ☐Drilling reports	UGR identified at 6.4 m in WW ID# 1471088	YES NO

Additional information: (attach borehole logs and records, as required)

See attached Chris Ullmann, CFO Specialist report. This report estimates the measurements listed above included that the site is at least 1m above the flood plain. Feedlot was built prior to 2000 and has never had flooding issues.

As part of Chris Ullmann report, you will see attached well diagram showing the wells on site. One well site ID#: 9901001 has been decommissioned.

Last updated: 08 Jan 18	****
1 - 1 - 1 - 1 - 1 - 1 - 1 - 1 - 1 - 1 -	XXXXX

## **Technical Document**



Application under the Agricultural Operation Practices Act for a confined feeding operation, manure collection area and/or manure storage facility(ies)

Surface water related of Water Wells If applicable, exemptio Surface Water	concerns from disconcerns from disconcerns from disconcerns from disconcerns from distant for 30 m distant cilities	2, 1471088, 288494, 2 rectly affected parties or reference rectly affected parties or reference requirements applied:  Groundwater score	erral agencies:	5575, 299270, 299272, and see the second seed of the s
Ground water related of Water Wells If applicable, exemptio Surface Water If applicable, exemptio ERST for proposed fa	oncerns from dia n for 100 m dist n for 30 m dista cilities	rectly affected parties or refe ance requirements applied: nce requirements applied:	Prral agencies:	YES NO  dition required: YES No  dition required: YES No
Water Wells  If applicable, exemptio  Surface Water  If applicable, exemptio  ERST for proposed fa	n for 100 m distantifications of the second collities	ance requirements applied: nce requirements applied:	N/A  YES NO Cond  N/A  YES NO Cond	dition required:
Surface Water If applicable, exemptio  ERST for proposed fa	n for 30 m dista	nce requirements applied:	N/A □ YES □ NO Cond	dition required: ☐ YES ☑ N
If applicable, exemptio	cilities		YES NO Cond	·
	,	Groundwater score	Surface water score	
Facility		Groundwater score	Surface water score	
	no new cons			File Number
N/A as there is a		truction proposed with	this application	
<b>ERST</b> for <u>existing</u> faci	lities			
Facility		Groundwater score	Surface water score	File Number
Catch basin		Low (51.7)	Low (39.6)	RA19010
Feedlot pens		Low (49.5)	Low (31.2)	RA19010
Groundwater or surf	ace water rela	ted comments, see next p	age	
C. Carlawater or surr	ace water rela	tea comments, see next p	ug~	



Application under the Agricultural Operation Practices Act for a confined feeding operation, manure collection area and/or manure storage facility(ies)

## DISTANCE OF ANY MANURE STORAGE FACILITY (EXISTING OR PROPOSED) TO NEIGHBOURING RESIDENCES

Name	Legal Land Description	Distance (m)	Zoning (LUB) Category	MDS Cat (1-4)	Distance (m)	Meets Regulations
Residence A	NE-34-29-26-W4	1150	Agriculture	1 1	1,079	Yes
Residence B	NE-34-29-26-W4	1480	Agriculture	1	1,460	Yes
Residence C	NE-34-29-26-W4	1620	Agriculture	1	1,577	Yes
Residence D	SE-33-29-26-W4	1060	Agriculture	17	1,047	Yes
Residence E	NW-27-29-26-W4	940	Agriculture	1	935	Yes
Residence F	NW-27-29-26-W4	903	Agriculture		884	Yes
Resid. G (owner owned)	NE-27-29-26-W4	NA	These resid	ences are i	under the co	ontrol of the
Resid. H (owner owned)	SE-27-29-26-W4	NA	applicants			

Methods used/margins of error to determine distance:

#### Additional information:

Google map measurements. See attached Area Plan for more detail

NRCB USE ONLY		<b>宗宇治理的法</b> 所以开始被制度
Methods used to determine distance (if	applicable): Google Earth	
Margin of error (if applicable):+/- 3	m	
Requirements: Category 1: 884m	Category 2:1,179m Category 3: 1,474m	Category 4: 2,359m
Technology factor:	□YES ☑NO	
Expansion factor:	✓YES □NO	
Waivers required:	□YES	
Walvers attached:	Waivers in file:	
MDS related concerns from directly affect	cted parties or referral agencies:	s 🗖 no
Comments:		
The village of Acme is locate	ed more than 3,400 metres southeast of t	the feedlot.
	inspector and I measured the distance to	
	cluded that we were satisfied that the dis	
least 884m from the runoff co	ontrol catch basin.	- 1/
Last updated: 08 Jan 18		Page XXXXXX
	NRCB USE ONLY	Page 8 of 44



Application under the Agricultural Operation Practices Act for a confined feeding operation, manure collection area and/or manure storage facility(ies)

## DISTANCE OF ANY MANURE STORAGE FACILITY (EXISTING OR PROPOSED) TO NEIGHBOURING RESIDENCES

Legal Land Description	Distance (m)	Zoning (LUB) Category	MDS Cat (1-4)	Distance (m)	Meets Regulations
SW-26-29-26-W4	906	Agriculture	1	906	Yes
NE-22-29-26-W4	977	Agriculture	1	977	Yes
NE-22-29-26-W4	986	Agriculture	11	990	Yes
NW-22-29-26-W4	1080	Agriculture	1 1	1,080	Yes
SE-28-29-26-W4	1690	Agriculture	1	1,507	Yes
_					
					1028 W. W.
	SW-26-29-26-W4 NE-22-29-26-W4 NE-22-29-26-W4 NW-22-29-26-W4	SW-26-29-26-W4 906 NE-22-29-26-W4 977 NE-22-29-26-W4 986 NW-22-29-26-W4 1080	(m) (LUB) Category  SW-26-29-26-W4 906 Agriculture  NE-22-29-26-W4 977 Agriculture  NE-22-29-26-W4 986 Agriculture  NW-22-29-26-W4 1080 Agriculture	(m) (LUB) (1-4)  SW-26-29-26-W4 906 Agriculture 1  NE-22-29-26-W4 977 Agriculture 1  NE-22-29-26-W4 986 Agriculture 1  NW-22-29-26-W4 1080 Agriculture 1	(m) (LUB) (1-4) (m)  SW-26-29-26-W4 906 Agriculture 1 906  NE-22-29-26-W4 977 Agriculture 1 977  NE-22-29-26-W4 986 Agriculture 1 990  NW-22-29-26-W4 1080 Agriculture 1 1,080

Methods used/margins of error to determine distance:

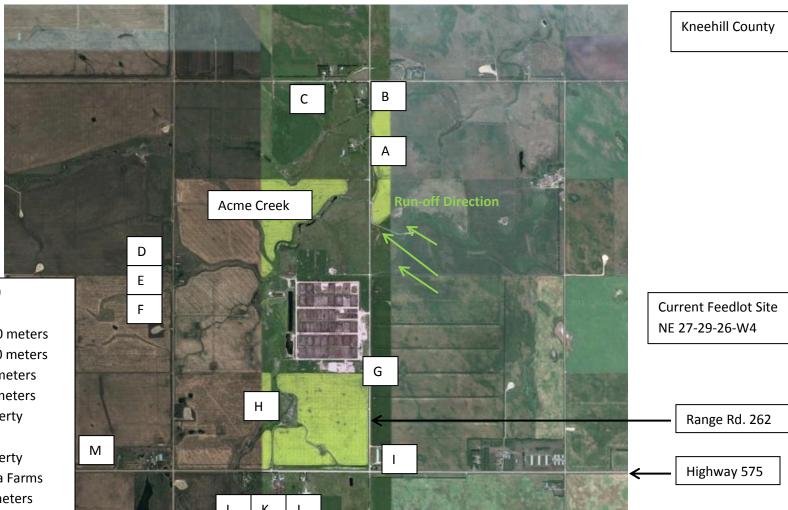
#### Additional information:

Google map measurements. See attached Area Plan for more detail.

Methods used to determine distance (if a Margin of error (if applicable):		
Requirements: Category 1: 884m	Category 2: 1,179m Category 3: 1,474m	ategory 4: 2,359m
Technology factor:	□YES ☑NO	
Expansion factor:	Myes □no	
Waivers required:	□YES ☑NO #	
Waivers attached:	Waivers in file:	
MDS related concerns from directly affect	ted parties or referral agencies: $\square$ YES $ ot  agreemant                                     $	NO
Comments:		
The village of Acme is located	d more than 3,400 metres southeast of the f	feedlot
Last updated: 08 Jan 18	NRCB USE ONLY	Page XXXXXX Page 9 of 44

#### Area Plan





# Residence existing when 16,000 head feedlot was built:

Residence A (Category 1) – 1150 meters
Residence B (Category 1) – 1480 meters
Residence E (Category 1) – 940 meters
Residence F (Category 1) – 903 meters
Residence G (Category 1) – Property
Owned by Korova Feeders
Residence H (Category 1) – Property
Owned by related party Sunterra Farms
Residence I (Category 1) – 906 meters
Residence J (Category 1) – 977 meters
Residence K (Category 1) – 986 meters

# New Residence outside of MDS When applying expansion factor:

Residence D (Category 1) – 1060 meters Residence C (Category 1) – 1620 meters Residence L (Category 1) – 1080 meters Residence M (Category 1) – 1690 meters

Residence L (Category 1) – 1080 meters

Page 10 of 44



April 30, 2019

Korova Feeders Ltd. Attn: Kendra Donnelly Box 65 Acme, AB TOM 0A0

Dear Mrs. Donnelly,

RE: Developments within 1050m of NE 27-29-26 W4M since 2000

As per your request, the table below notes the developments around the above referenced lands since 2000.

Residence D

NON-RESIDENCE

NON-RESIDENCE

NON-RESIDENCE

Residence M Residence L

Residence C

Legal	Development	Notes
SE 33-29-26 W4	Single Family Dwelling with Garage	File No. 3628-17
SE 28-29-26 W4, Plan 0811867, Blk 1, Lot 1	Horse Barn	File No. 3585-16
NE 34-29-26 W4	Goat Building/Office Creamery	File No. 3480-15
SE 3-30-26 W4	Carport & Decks	File No. 3508-15
SE 28-29-26 W4 Plan 0811867, Blk 1, Lot 1	House and Garage	File No. 2935-08
NW 22-29-26 W4	Replace Single Family Dwelling	File No. 2965-08
NE 34-29-26 W4	Single Family Dwelling	File No. 2530-04

<sup>\*</sup>The last 2 digits of the file number are the year when the development was applied for

If you require any further information, please contact our office.

Kind regards,


KNEEHILL COUNTY

Brandy Hay-Morgan

Planning & Development Officer

PO Box 400, 1600 - 2nd Street NE, Three Hills, AB T0M 2A0
Telephone 403-443-5541 • Toll Free 1-866-443-5541 • Fax 403-443-5115

Email: office@kneehillcounty.com • www.kneehillcounty.com



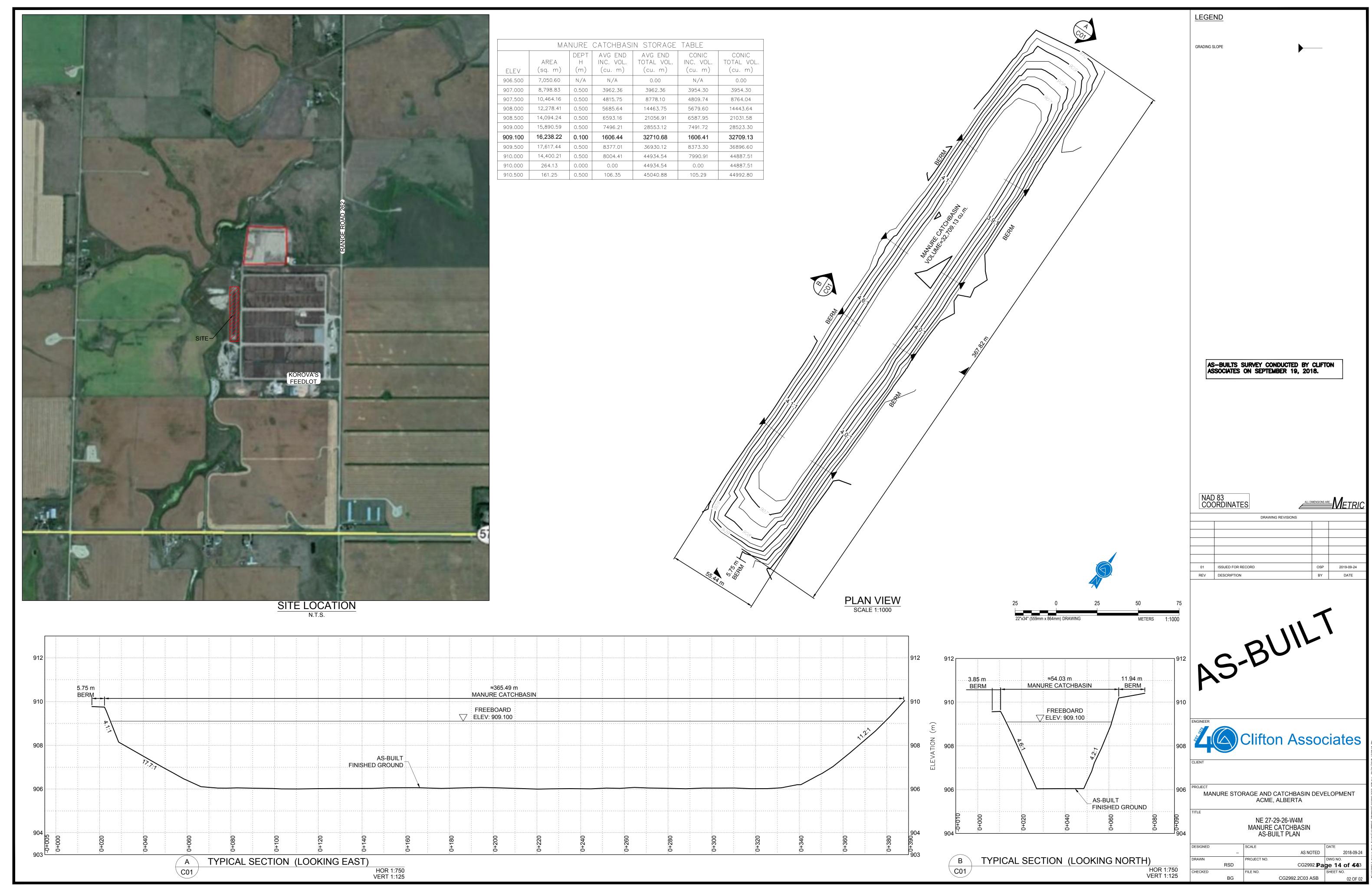
	ANNUAL RUNOFF CATCHBASIN STORAGE CAPACITY (As-Built Survey Sept 2018)								
	Ave. End Area Total Vol. (m <sup>3</sup> )	Ave. End Area Vol. (m³)	Depth (m)	Contour Surface Area (m²)	Contour Surface Elevation (m)	Rainfall Runoff Estimated (m³)	Weighted Runoff Coefficient (unitless)	One Day Rainfall (mm)	Contributing Drainage Area (Ha)
	0	0	0	5,665	906.1	30,422	0.85	105.00	34.086
	1.206	1206	0.2	6,395	906.3	30,422	0.03	103.00	34.000
1	2,551	1345	0.2	7,051	906.5		Į.		
	4,029	1478	0.2	7.729	906.7	References:			
	5,646	1618	0.2	8.447	906.9	Province of Alberta, Agricultural Operation Practices Act			
1	7,404	1758	0.2	9,132	907.1				Schedule 2 - Table 2 P
1	9,296	1892	0.2	9,785	907.3			nedule 2	Sch
1	11,321	2025	0.2	10,464	907.5				
1	13,484	2163	0.2	11,170	907.7			Catch Basin Volume	
	15,791	2307	0.2	11,903	907.9		a 1 in 30 year	one day rainfall that has	One Day Rainfall (mm): A probability.
	18,248	2456	0.2	12,660	908.1				
	20,853	2605	0.2	13,389	908.3		lefant		One Day Rainfull Runoff V Drainage Area a One Day I
	23,601	2748	0.2	14,094	908.5		CENT	CHILD'S A KARON COCK	Dramage Area Tour Day :
	26,494	2893	0.2	14,836	908.7			able 1	Τ.
	29,532	3038	0.2	15,541	908.9			cefficients for	
1:30yr Rainfall	30,422							aved Drainage Areas	Paved and Unpa
At freeboard	32,709	3178	0.2	16,238	909.1		ff Corff rion		
	32,778	3247	0.2	16,928	909.3		Drainage Area	ord Drainage Area Poved	Lin Mysar probability   Enpair
	36,233	3455	0.2	17,617	909.5		10	0.65	37.95
Spill Elevation	38,016	1783	0.1	18.040	909.6		1.0	0.11	3( - 10)

NOTES: The pens will be cemented 65% of their gross area. Weighted Runoff Coefficient Calculations Weighted

runoff Runoff Area (m²) Coefficient Coefficient 1

Surface Type Cemented Pens 172,696 172696 117715.7 Unpaved Areas 168,165 0.70 340,861 0.85 Total

 $Composite C - \frac{\sum \left(C_{Individual Areas}\right) \left(A_{Irdividual Areas}\right)}{A_{Total Area}}$ 





Application under the Agricultural Operation Practices Act for a confined feeding operation, manure collection area and/or manure storage facility(ies)

LAND BASE FOR MANURE AND COMPOST APPLICATION (for approvals and registrations only)

Name of landowner(s)*	Legal Land Description	Area ** (usable hectares)	Soil Zone	NRCB USE ONLY Area unsuitable:
Doug & Helga Price	NE-30-29-25-W4	52.21	Black	(*)
Doug & Helga Price	NW-30-29-25-W4	56.64	Black	
Doug & Helga Price	NE-35-29-26-W4	61.70	Black	
Doug & Helga Price	NW-35-29-26-W4	63.72	Black	
Doug & Helga Price	SE-35-29-26-W4	62.11	Black	
	TOTAL	296.38		

<sup>\*</sup>If you are **not** the registered land owner, please attach copies of land use agreements signed by all landowners.

Additional information: (attach copies of all signed land use agreements)

See attached worksheet and signed land use agreements

Last updated: 08 Jan 18

,570 hectares			
			YES INO
quired: YES NO	If yes, Agreements in file	: M Agreement	ts attached:
☐ YES ☑ NO	Plan attached:	☐ Plan in file	
6	and available for man	uired: YES NO If yes, Agreements in file	and available for manure application Requirement Met:  Muired: YES NO If yes, Agreements in file: Agreement

NRCB USE ONLY

Page XXXXXX

Page 15 of 44

<sup>\*\*</sup> Available manure spreading area (do not include required setback areas from residences, common bodies of water, water wells, etc.) (to convert from acres to hectares divide acres by 2.47)



Application under the Agricultural Operation Practices Act for a confined feeding operation, manure collection area and/or manure storage facility(ies)

LAND BASE FOR MANURE AND COMPOST APPLICATION (for approvals and registrations only)

Name of landowner(s)*	Legal Land Description	Area ** (usable hectares)	Soil Zone	NRCB USE ONLY Area unsuitable:
Doug & Helga Price	SW-35-29-26-W4	64.41	Black	
2031062 Alberta Ltd.	SW-7-30-25-W4	53.77	Black	
Echo Sand Ranching Ltd.	SE-12-30-26-W4	61.96	Black	
Echo Sand Ranching Ltd.	NE-1-30-26-W4	64.29	Black	
Echo Sand Ranching Ltd.	SE-11-30-26-W4	64.78	Black	
	TOTAL	309.21		The state of the s

<sup>\*</sup>If you are **not** the registered land owner, please attach copies of land use agreements signed by all landowners.

Additional information: (attach copies of all signed land use agreements)

See attached worksheet and signed land use agreements

Last updated: 08 Jan 18

		EFE.		Symbol
	Requirement Met:		☐ YES ☐ NO	
☐ YES ☐ NO If yes,	Agreements in file:		Agreements attached:	
☐ YES ☐ NO	Plan attached:		Plan in file:	
		☐ YES ☐ NO If yes, Agreements in file:	☐ YES ☐ NO If yes, Agreements in file: ☐	☐ YES ☐ NO If yes, Agreements in file: ☐ Agreements attached:

NRCB USE ONLY

PageXXXXXX

Page 16 of 44

<sup>\*\*</sup> Available manure spreading area (do not include required setback areas from residences, common bodies of water, water wells, etc.) (to convert from acres to hectares divide acres by 2.47)



Application under the Agricultural Operation Practices Act for a confined feeding operation, manure collection area and/or manure storage facility(ies)

LAND BASE FOR MANURE AND COMPOST APPLICATION (for approvals and registrations only)

Name of landowner(s)*	Legal Land Description	Area ** (usable hectares)	Soil Zone	NRCB USE ONLY Area unsuitable:
Echo Sand Ranching Ltd.	SW-2-30-26-W4	57.52	Black	
Echo Sand Ranching Ltd.	NE-2-30-26-W4	63.89	Black	
Echo Sand Ranching Ltd.	SE-2-30-26-W4	55.49	Black	
Echo Sand Ranching Ltd.	NW-22-29-26-W4	57.03	Black	
Echo Sand Ranching Ltd.	SE-34-29-26-W4	58.19	Black	
	TOTAL	292.13		

<sup>\*</sup>If you are **not** the registered land owner, please attach copies of land use agreements signed by all landowners.

Additional information: (attach copies of all signed land use agreements)

See attached worksheet and signed land use agreements

Last updated: 08 Jan 18

NRCB USE ONLY				
Land base required:				
Land base listed:				
Area not suitable:				
Available area		Requirement Met:	☐ YES ☐ NO	
and spreading agreements required:	☐ YES ☐ NO If yes,	Agreements in file:	Agreements attached:	
Manure Management Plan:	☐ YES ☐ NO	Plan attached:	Plan in file:	

**NRCB USE ONLY** 

Page XXXXXX

Page 17 of 44

<sup>\*\*</sup> Available manure spreading area (do not include required setback areas from residences, common bodies of water, water wells, etc.) (to convert from acres to hectares divide acres by 2.47)



Application under the Agricultural Operation Practices Act for a confined feeding operation, manure collection area and/or manure storage facility(ies)

#### LAND BASE FOR MANURE AND COMPOST APPLICATION (for approvals and registrations only)

Name of landowner(s)*	Legal Land Description	Area ** (usable hectares)	Soil Zone	NRCB USE ONLY Area unsuitable:
Lindac Farms Ltd.	NW-14-30-26-W4	48.99	Black	
Lindac Farms Ltd.	NE-14-30-26-W4	52.53	Black	
Lindac Farms Ltd.	SW-25-30-26-W4	52.15	Black	
Bill and Jean Taylor	NW-25-30-26-W4	40.08	Black	
Bill and Jean Taylor	NW-23-30-26-W4	48.58	Black	
	TOTAL	242.32		

<sup>\*</sup>If you are **not** the registered land owner, please attach copies of land use agreements signed by all landowners.

Additional information: (attach copies of all signed land use agreements)

See attached worksheet and signed land use agreements

Last updated: 08 Jan 18

		2 11	SALE HANDER	
	Requirement Met:		☐ YES ☐ NO	
☐ YES ☐ NO If yes,	Agreements in file:		Agreements attached:	
☐ YES ☐ NO	Plan attached:		Plan in file:	
		☐ YES ☐ NO If yes, Agreements in file:	☐ YES ☐ NO If yes, Agreements in file: ☐	☐ YES ☐ NO If yes, Agreements in file: ☐ Agreements attached:

**NRCB USE ONLY** 

Page 18 of 44

<sup>\*\*</sup> Available manure spreading area (do not include required setback areas from residences, common bodies of water, water wells, etc.) (to convert from acres to hectares divide acres by 2.47)



Application under the Agricultural Operation Practices Act for a confined feeding operation, manure collection area and/or manure storage facility(ies)

LAND BASE FOR MANURE AND COMPOST APPLICATION (for approvals and registrations only)

Name of landowner(s)*	Legal Land Description	Area ** (usable hectares)	Soil Zone	NRCB USE ONLY Area unsuitable:
Bill and Jean Taylor	NE-22-30-26-W4	12.15	Black	
Bill and Jean Taylor	SE-22-30-26-W4	54.37	Black	
Bill and Jean Taylor	SW-23-30-26-W4	32.39	Black	
Bill and Jean Taylor	SE-23-30-26-W4	24.29	Black	
Sunterra Farms	NE-28-29-26-W4	58.7	Black	
	TOTAL	181.9		

<sup>\*</sup>If you are **not** the registered land owner, please attach copies of land use agreements signed by all landowners.

Additional information: (attach copies of all signed land use agreements)

See attached worksheet and signed land use agreements

NRCB USE ONLY				
and base required:				
and base listed:				
Area not suitable:				
available area		Requirement Met:	☐ YES ☐ NO	
and spreading agreements required:	☐ YES ☐ NO If yes,	Agreements in file:	Agreements attached:	
anure Management Plan:	☐ YES ☐ NO	Plan attached:	Plan in file:	

NRCB USE ONLY

Page XXXXX Page 19 of 44

<sup>\*\*</sup> Available manure spreading area (do not include required setback areas from residences, common bodies of water, water wells, etc.) (to convert from acres to hectares divide acres by 2.47)



Application under the Agricultural Operation Practices Act for a confined feeding operation, manure collection area and/or manure storage facility(ies)

LAND BASE FOR MANURE AND COMPOST APPLICATION (for approvals and registrations only)

Name of landowner(s)*	Legal Land Description	Area ** (usable hectares)	Soil Zone	NRCB USE ONLY Area unsuitable:
Sunterra Farms	SW-34-29-26-W4	42.51	Black	
Sunterra Farms	NW-27-29-26-W4	60.73	Black	
Sunterra Farms	SW-27-29-26-W4	58.70	Black	
Sunterra Farms	SE-27-29-26-W4	60.73	Black	
Sunterra Farms	SE-22-29-26-W4	63.97	Black	
	TOTAL	286.64		

<sup>\*</sup>If you are **not** the registered land owner, please attach copies of land use agreements signed by all landowners.

Additional information: (attach copies of all signed land use agreements)

See attached worksheet and signed land use agreements

Last updated: 08 Jan 18

NRCB USE ONLY						
Land base required:						
and base listed:						
Area not suitable:						
Available area			Requirement Met:		☐ YES ☐ NO	
and spreading agreements required:	☐ YES ☐ NO	If yes,	Agreements in file	: 🗆	Agreements attached:	
Manure Management Plan:	☐ YES ☐ NO		Plan attached:		Plan in file:	

**NRCB USE ONLY** 

Page 20 of 44

<sup>\*\*</sup> Available manure spreading area (do not include required setback areas from residences, common bodies of water, water wells, etc.) (to convert from acres to hectares divide acres by 2.47)



Application under the Agricultural Operation Practices Act for a confined feeding operation, manure collection area and/or manure storage facility(ies)

LAND BASE FOR MANURE AND COMPOST APPLICATION (for approvals and registrations only)

Name of landowner(s)*	Legal Land Description	Area ** (usable hectares)	Soil Zone	NRCB USE ONLY Area unsuitable:
Sunterra Farms	SW-30-29-25-W4	44.53	Black	
Arda Farms	NE-15-29-26-W4	59.88	Black	59.88 (*)
Arda Farms	SE-15-29-26-W4	48.58	Black	48.58 (*)
Arda Farms	SW-15-29-26-W4	48.58	Black	48.58 (*)
Arda Farms	S1/2-21-29-26-W4	128.66	Black	
	TOTAL	330.24	(*) Land Korova I	s already include

<sup>\*</sup>If you are **not** the registered land owner, please attach copies of land use agreements signed by all landowners.

Additional information: (attach copies of all signed land use agreements)

See attached worksheet and signed land use agreements

				and the second second	
Manure Management Plan:	☐ YES ☐ NO		Plan attached:	Plan in file:	
and spreading agreements required:	☐ YES ☐ NO	If yes,	Agreements in file:	Agreements attached:	
vailable area			Requirement Met:	☐ YES ☐ NO	
rea not suitable:					
and base listed:					
and base required:and base listed:					

<sup>\*\*</sup> Available manure spreading area (do not include required setback areas from residences, common bodies of water, water wells, etc.) (to convert from acres to hectares divide acres by 2.47)



Application under the Agricultural Operation Practices Act for a confined feeding operation, manure collection area and/or manure storage facility(ies)

LAND BASE FOR MANURE AND COMPOST APPLICATION (for approvals and registrations only)

Name of landowner(s)*	Legal Land Description	Area ** (usable hectares)	Soil Zone	NRCB USE ONLY Area unsuitable:
Arda Farms	NW-16-29-26-W4	52.19	Black	
Woodridge Farms Ltd.	SE-6-30-26-W4	54.66	Black	
Woodridge Farms Ltd.	SW-7-30-26-W4	63.85	Black	
Woodridge Farms Ltd.	SE-31-29-26-W4	63.68	Black	
Woodridge Farms Ltd.	SW-31-29-26-W4	63.52	Black	
	TOTAL	297.89		

<sup>\*</sup>If you are **not** the registered land owner, please attach copies of land use agreements signed by all landowners.

Additional information: (attach copies of all signed land use agreements)

See attached worksheet and signed land use agreements

Last updated: 08 Jan 18

NRCB USE ONLY			W.		
Land base required:					
Land base listed:					
Area not suitable:					
Available area		Requirement Met:		☐ YES ☐ NO	
Land spreading agreements required:	☐ YES ☐ NO If yes,	Agreements in file	: 🗆	Agreements attached:	
Manure Management Plan:	☐ YES ☐ NO	Plan attached:		Plan in file:	

NRCB USE ONLY

Page XXXXX Page 22 of 44

<sup>\*\*</sup> Available manure spreading area (do not include required setback areas from residences, common bodies of water, water wells, etc.) (to convert from acres to hectares divide acres by 2.47)



Application under the Agricultural Operation Practices Act for a confined feeding operation, manure collection area and/or manure storage facility(ies)

LAND BASE FOR MANURE AND COMPOST APPLICATION (for approvals and registrations only)

Name of landowner(s)*	Legal Land Description	Area ** (usable hectares)	Soil Zone	NRCB USE ONLY Area unsuitable:
Woodridge Farms Ltd.	SE-30-29-26-W4	64.78	Black	
Woodridge Farms Ltd.	SW-30-29-26-W4	64.78	Black	
Sawyer Farms Ltd.	N1/2-32-29-26-W4	97.17	Black	
Sawyer Farms Ltd.	N1/2-33-29-26-W4	95.55	Black	
Sawyer Farms Ltd.	S1/2-33-29-26-W4	123.48	Black	
	TOTAL	445.75		

<sup>\*</sup>If you are **not** the registered land owner, please attach copies of land use agreements signed by all landowners.

Additional information: (attach copies of all signed land use agreements)

See attached worksheet and signed land use agreements

Last updated: 08 Jan 18

NRCB USE ONLY				
and base required:				
and base listed:				
Area not suitable:				
Available area		Requirement Met:	☐ YES ☐ NO	
and spreading agreements required:	☐ YES ☐ NO If yes,	Agreements in file:	Agreements attached:	
Manure Management Plan:	☐ YES ☐ NO	Plan attached:	Plan in file:	

**NRCB USE ONLY** 

Page 23 of 44

<sup>\*\*</sup> Available manure spreading area (do not include required setback areas from residences, common bodies of water, water wells, etc.) (to convert from acres to hectares divide acres by 2.47)



Application under the Agricultural Operation Practices Act for a confined feeding operation, manure collection area and/or manure storage facility(ies)

LAND BASE FOR MANURE AND COMPOST APPLICATION (for approvals and registrations on	LAND	BASE FOR MAN	URE AND COMPOS	T APPLICATION (	for approvals and	registrations or	llv'
--	------	--------------	----------------	-----------------	-------------------	------------------	------

Name of landowner(s)*	Legal Land Description	Area ** (usable hectares)	Soil Zone	NRCB USE ONLY Area unsuitable:
Bryan and Kendra Donnelly	SW-6-30-26-W4	44.67	Black	
	TOTAL	44.67		

Additional information: (attach copies of all signed land use agreements)

See attached worksheet and signed land use agreements

Last updated: 08 Jan 18

NRCB USE ONLY				
Land base required:				
Land base listed:				
Area not suitable:				
Available area		Requirement Met:	☐ YES ☐ NO	
Land spreading agreements required:	☐ YES ☐ NO If yes,	Agreements in file:	Agreements attached:	
Manure Management Plan:	☐ YES ☐ NO	Plan attached:	Plan in file:	

**NRCB USE ONLY** 

Page 24 of 44

<sup>&</sup>quot;If you are **not** the registered land owner, please attach copies of land use agreements signed by all landowners.

<sup>\*\*</sup> Available manure spreading area (do not include required setback areas from residences, common bodies of water, water wells, etc.) (to convert from acres to hectares divide acres by 2.47)

Korova Feeders Ltd. Land for Manure Usable Area Calculation - as per google maps estimated usable area calculation

			Less slough/cre	eks,			
			trees, tree line,		Usable Area	Usable Area	
Owner	Legal Land	Total Area	farmyards, etc.		(acres)	(hectares)	Soil type
Doug & Helga Price	NE-30-29-25-W4	128.97		0	128.97	52.21	black
Doug & Helga Price	NW-30-29-25-W4	139.89		0	139.89	56.64	black
Doug & Helga Price	NE-35-29-26-W4	160		7.6	152.4	61.70	black
Doug & Helga Price	NW-35-29-26-W4	158.6		1.2	157.4	63.72	black
Doug & Helga Price	SE-35-29-26-W4	160		6.5988	153.4012	62.11	black
Doug & Helga Price	SW-35-29-26-W4	160.12		1.02	159.1	64.41	black
Doug & Heiga Frice							
2031062 Alberta Ltd. (100%							
owned by Doug & Helga Price)	SW-7-30-25-W4	160		27.18	132.82		
Echo Sand Ranching Ltd.	SE-12-30-26-W4	160		6.97	153.03		
Echo Sand Ranching Ltd.	NE-1-30-26-W4	160	)	1.2	158.8	64.29	black
Echo Sand Ranching Ltd.	SE-11-30-26-W4	160	1	C	160	64.78	black
Echo Sand Ranching Ltd.	SW-2-30-26-W4	-142.08	1	(	142.08		black
Echo Sand Ranching Ltd.	NE-2-30-26-W4	160	)	2.2	157.8		black
Echo Sand Ranching Ltd.	SE-2-30-26-W4	154.44	Į.	17.37	137.07	55.49	black
Echo Sand Ranching Ltd.	NW-22-29-26-W4	140.87	7	(	140.87	57.03	black
Echo Sand Ranching Ltd.	SE-34-29-26-W4	160	)	16.26	143.74		black
Lindac Farms Ltd.	NW-14-30-26-W4	130	)	9	121		black
Lindac Farms Ltd.	NE-14-30-26-W4	140	)	10.26	129.74	52.53	black
Lindac Farms Ltd.	SW-25-30-26-W4	130	)	1.2	128.8	52.15	black
Bill and Jean Taylor	NW-25-30-26-W4	100	)		1 99	40.08	black
Bill and Jean Taylor	NW-23-30-26-W4	120			120	48.58	black
Bill and Jean Taylor	NE-22-30-26-W4	30			30	12.15	black
Bill and Jean Taylor	SE-22-30-26-W4	140	)	5.	7 134.:	54.37	black
Bill and Jean Taylor	SW-23-30-26-W4	80			0 8	32.39	black
Bill and Jean Taylor	SE-23-30-26-W4	60			0 60	24.29	black
Sunterra Farms	NE-28-29-26-W4	14			0 14	5 58.70	black
Sunterra Farms	SW-34-29-26-W4	10			0 10	5 42.51	black
Sunterra Farms	NW-27-29-26-W4	150			0 15	0 60.73	black
Sunterra Farms	SW-27-29-26-W4	14			0 14	5 58.70	black
Sunterra Farms	SE-27-29-26-W4	15			0 15		black
Sunterra Farms	SE-22-29-26-W4	15			0 15	8 63.97	black
Sunterra Farms	SW-30-29-25-W4	11			0 11	0 44.53	black
	NE-15-29-26-W4	15		2.		9 59.88	black
Arda Farms Arda Farms	SE-15-29-26-W4	12			0 12	0 48.58	black
Arda Farms	SW-15-29-26-W4	12			0 12		black
Arda Farms	S1/2-21-29-26-W4	32		2.		8 128.66	black
	NW-16-29-26-W4	14		11.			black
Arda Farms	SE-6-30-26-W4	13			0 13		black
Woodridge Farms Ltd.	SW-7-30-26-W4	16		2.			black
Woodridge Farms Ltd.	SE-31-29-26-W4	16		2.			black
Woodridge Farms Ltd.	SW-31-29-26-W4	16			1 156.		black
Woodridge Farms Ltd.	SE-30-29-26-W4	16			0 16		black
Woodridge Farms Ltd.	SW-30-29-26-W4	16			0 16		B black
Woodridge Farms Ltd.	N1/2-32-29-26-W4				0 24		black
Sawyer Farms Ltd.	N1/2-33-29-26-W4				0 23		black
Sawyer Farms Ltd.	S1/2-33-29-26-W4				0 30		B black
Sawyer Farms Ltd.	SW-6-30-26-W4	16		49.6			7 black
Bryan and Kendra Donnelly	300-0-30-20-004	6,923.9		187.9	and the second second		
		0,323.3	5	237.3	- 7,	Pag	e 25 of 44

## **Technical Document**



Application under the Agricultural Operation Practices Act for a confined feeding operation, manure collection area and/or manure storage facility(ies)

PLANS	
Submitted and attached construction plans	□yes <b>X</b> no
Submitted aerial photos	ĭYES □NO
Submitted photos	□YES XINO
GRANDFATHERING:	
On this application:	ĭ Yes □ No
The last development permit issu	were permitted by Kneehill County through three development permits used by the county in 2000 was for 16,000 heads of beef cattle. and grandfathering determination are included in an appendix    Yes No If yes, list application/decision number
DEEMING CAPACITY:	☑Yes □No
Comments:	v and grandfathering determination are included in an appendix to

## **Technical Document**



Application under the Agricultural Operation Practices Act for a confined feeding operation, manure collection area and/or manure storage facility(ies)

ALL SIGNATURES IN	I FILE:	∑Yes □No		
DATES OF APPROVA	L OFFICER SITE V	VISITS:		
March 22, 2019				
June 25, 2019				
July 31, 2019				
CORRESPONDENCE	WITH MUNICIPAL	ITIES AND REFEI	RRAL AGENCIE	S.
Date deeming letters sent _				<b>-</b>
Municipality: Kneehill				
Letter sent	Response received	X written/email	□verbal	no comments received
Alberta Health Services:				
Letter sent	Response received	✓ written/email	□verbal	☐no comments received
Alberta Environment and	Parks:			
☑ Letter sent	X Response received	₩ritten/email	□verbal	no comments received
Alberta Transportation:	□ N/A			
Letter sent	X Response received	Xwritten/email	□verbal	no comments received
Alberta Regulatory Service	ces: X N/A			
Letter sent	Response received	□written/email	□verbal	no comments received
Other: Mountain View	v County			
	Response received	<b>X</b> written/email	□verbal	no comments received
Other:				
☐ Letter sent ☐	Response received	□written/email	□verbal	☐no comments received

#### Echo Sand Ranching Ltd.

Doug and Helga Price
PO Box 179 Acme Alberta TOMOA0

To whom it may concern;

RE: Approval for Korova Feeders Ltd. to spread manure on Echo Sand Ranching Ltd. and Doug & Helga Price owned land.

This letter is to give formal approval to Korova Feeders Ltd. to spread manure on the following land base;

Doug & Helga Price Land	Black Soil Acres
NE-30-29-25-W4	
NW-30-29-25-W4	
SW-7-30-25-W4	
SE-12-30-26-W4	
NE-1-30-26-W4	
SE-11-30-26-W4	
NE-35-29-26-W4	
NW-35-29-26-W4	
SE-35-29-26-W4	
SW-35-29-26-W4	
SW-2-30-26-W4	
NE-2-30-26-W4	
SE-2-30-26-W4	
NW-22-29-26-W4	
SE-34-29-26-W4	2410

If you require any additional information please contact Doug Price at the following contact information.

Sincerely,

**Doug Price** 

Jong Tee

BILL TAYLOR

## KOROVA FEEDERS LTD BOX 65 ACME, AB. TOM 0A0

I, LINPAC FARM'S 2	, agree to let Korova
Feeders Ltd. of Acme, Alberta, sp	oread manure (abiding by NRCB
guidelines) from feedlot located	on NE-27-29-26-W4M, on the
following land:	
Legal Land Locations: Ac	cres:
NW 14 3026 W4	130
NE 14 30 26 WY	140
SW 25 30 26 W4	130
	400
	5 1 1 1 1 1 1 1 1 5 1 5 1 5 1 5 1 5 1 5
	Feeders Ltd. and LINDAC FARMS
, will end January 1, 2025, at wh	
like to renew an additional 5 year	r term contract if agreed upon
by signing party.	
Date: APRIL 3 2019	7
Signature: Willia a	, Zeja.
Signature: Bung	1
	Page 27 of 44

## BOX 65 ACME, AB. TOM 0A0

I, BILL & Jean	TAYLOR, agree to let Korova
Feeders Ltd. of Acme, Alb	erta, spread manure (abiding by NRCB
guidelines) from feedlot l	located on NE-27-29-26-W4M, on the
following land:	
Legal Land Locations:	Acres:

Legal Land Locations.	103.
NW 25 30 26 W4	100
NW Z3 30 26 W4	120
NE 22 30 26 W4	30
SE ZZ 30 Z6 W4	140
SW 23 30 26 6/4	80
SE 23 30 26 W4	60

This agreement between Korova Feeders Ltd. and Buc & Jaw Taylor, will end January 1, 2025, at which time Korova Feeders would like to renew an additional 5 year term contract if agreed upon by signing party.

Date: PARIC 3 2019	
Signature: Wien a. ze.	
Signature: Doney 1	Page 28 of 44

I, SUNTERRA FARMS	, agree to let Korova
Feeders Ltd. of Acme, Alberta, spread	manure (abiding by NRCE
guidelines) from feedlot located on NI	E-27-29-26-W4M, on the
following land:	

Legal Land Locations: Acres: 5 BOY5 145 NE 28 29 26 WH wH 105 RAY'S NW 27 29 26 W4 150 PIFOT. 5W 27 29 26 W4 BATES 145 150 Weibes SE 26 WH 27 29 SE 22 29 26 WY 158 PIC EMET SW 30 29 25 W4 110 Lukty

963

This agreement between Korova Feeders Ltd. and Suntered Green'S, will end January 1, 2025, at which time Korova Feeders would like to renew an additional 5 year term contract if agreed upon by signing party.

Date: HPRIC 1 2019

Signature: MML

Signature: Jones Te

Page 29 of 44

I,	ARDA	FARM	LTD	, agree to let Korova
Fe	eders Ltd. o	f Acme, Alber	ta, spread m	nanure (abiding by NRCB
gu	idelines) fro	m feedlot loc	ated on NE-2	27-29-26-W4M, on the
fo	llowing land	:		

Legal Lar	id Locations:	AC	cres:	
NE 1	5 29 2	6 W4	150	
SE 1	5 29 26	; w4	120	
sw 1	5 29 26	w4	120	
5/2 2	1 29 26	w4	320	
NW 1	6 29 26	WH	140	
				850

This agreement between Korova Feeders Ltd. and ARDA FARMS LTD, will end January 1, 2025, at which time Korova Feeders would like to renew an additional 5 year term contract if agreed upon by signing party.

Date: MARCH 30th 2016	7
Signature: Jay a Duric	
Signature: Journ 1	Page 30 of 44

I, <u>Woodridge Farms Utd</u>, agree to let Korova Feeders Ltd. of Acme, Alberta, spread manure (abiding by NRCB guidelines) from feedlot located on NE-27-29-26-W4M, on the following land:

Legal Land Locations:	Acres:	
SE6-30-26-4	/32	
8W7 30-26-4	160	
SE 31-29-26-4	160	
SW 31 29 26 -4	160	
SE 30-29-26-4	160	
SW 30-29-26-4	160	

This agreement between Korova Feeders Ltd. and woodslike Farm LT, will end January 1, 2025, at which time Korova Feeders would like to renew an additional 5 year term contract if agreed upon by signing party.

Date:	april 1 2019	
Signature:	A Sawfra	
Signature:	Jony tee	Page 31 of 44

# BOX 65 ACME, AB. TOM 0A0

I, Matt Sawye Sawye Farms LTD., agree to let Korova Feeders Ltd. of Acme, Alberta, spread manure (abiding by NRCB guidelines) from feedlot located on NE-27-29-26-W4M, on the following land:

Legal Land Locations: Acre	es:
N/2 Section 32 TWP 29 Roge 26 WY	240
NES section 33 TWP 29 Raye 26 WY	236
5/2 Sedin 33 TWP 29 Roge 26 44	305
	781
the state of the s	

This agreement between Korova Feeders Ltd. and Sawye Farms LTD., will end January 1, 2025, at which time Korova Feeders would like to renew an additional 5 year term contract if agreed upon by signing party.

Date: /	March 31 2019	
Signature:	Thy Swys	
Signature:	Jong 12	Page 32 of 44

I, Bryan & Kendra Donnelly, agree to let Korova	
Feeders Ltd. of Acme, Alberta, spread manure (abiding by NRCB	
guidelines) from feedlot located on NE-27-29-26-W4M, on the	
following land:	
Legal Land Locations: Acres:	
SW-6-30-26-144 160	
This agreement between Korova Feeders Ltd. and Bryanskerdro	1
, will end January 1, 2025, at which time Korova Feeders would	
like to renew an additional 5 year term contract if agreed upon	
by signing party.	
by signing party.	
Date: 30-Apr-2019	
Date.	
Signature: Konnelly	
D -700	
Signature:	



April 29, 2019

#### RE: NRCB Application Support for Korova-West

To Whom It May Concern:

The general recommendation for minimum space per animal for feedlot finishing cattle, housed in open-air, paved/concrete-floor pens, ranges from 50-60 sq ft/animal (1,2,3,4). In pens where only 65% of the surface is paved/concrete-floor, the recommendation equates to a minimum space per animal that is about 77-92 sq ft/animal on a *pro rata* basis. As a result, pens with roller compacted concrete (RCC) on 65% of the pen surface, and a minimum space of 100 sq ft/animal, are in compliance with these recommendations.

The general recommendation for minimum feed bunk space for feedlot finishing cattle fed *ad libitum* is 3-4 inches/animal for 400-800 lb feeder animals and 4-6 inches/animal for larger cattle that are closer to slaughter (3). As a result, pens with RCC that have a minimum feed bunk space per animal of 3-6 inches and provide *ad libitum* access to high-concentrate finishing diets are in compliance with these recommendations.

As it pertains to the effect of RCC on animal health and performance, the interim results from a recent multi-year study in Alberta, funded by Alberta Agriculture and Forestry – Research Branch, have shown a lower incidence of lameness and a trend towards improved feedlot performance in cattle housed in pens with RCC, as compared to pens with conventional clay floors (5).

Based on both compliance with general recommendations for minimum space per animal and minimum feed bunk space per animal for feedlot finishing cattle and the interim results of the RCC feedlot study, pens with RCC on 65% of the pen surface and a minimum space per animal of 100 sq ft/animal and 3-6 inches of bunk space should actually have positive impacts on animal health and performance.

If you have any questions or concerns, please contact me at your convenience.

Sincerely

Calvin Booker, DVM, MVetSc

Research Manager

References Enclosed

Feedlot Health
Management Services Ltd.
PO Box 140
Okotoks, Alberta
Canada T1S 2A2

tel: 403 938 5151 fax: 403 938 5175

www.fcedlathealth.com

GK Jim DVM · CW Booker DVM MVetSc · BK Wildman DVM · T Perrett BScAgr DVM · RK Fenton DVM · LO
Burciaga Robles MVZ MSc PhD · ML May ASc BSc MSc PhD · OC Schunicht BSc DVM · SJ Hannon DVM
MVetSc PhD · G Paradis DVM · RE Peterson BSc MSc PhD · EJ Behlke BSc MSc PhD DVM · SL Parr BSc MSc
PhD · LE Felix IAZ · DL Johnson BSc MSc DVM · ZD Paddock BSc MSc PhD · BN Warr BSc DVM · RD
Rademacher BSc DVM · S van de Pol BEng & Soc DVM · AL Shreck BSc MSc PhD · MJ Quinn BSc MSc PhD ·
JC Simroth BSc MSc PhD

Page 34 of 44



#### References

- Beef feeding operation siting and design basics [website on the Internet]. c2013 North Dakota State University Extension Service. Available from: https://www.ag.ndsu.edu/publications/livestock/beef-feeding-operation-siting-and-design-basics/nm1155.pdf Last accessed April 15, 2019.
- 2. Planning a new cattle feedlot [website on the Internet]. c2007 The Board of Regents of the University of Nebraska. Available from: http://digitalcommons.unl.edu/cgi/view content.cgi?article=5873&context=extensionhist Last accessed April 15, 2019.
- 3. Guide for the care and use of agricultural animals in research and teaching [website on the Internet]; c2010 Federation of Animal Sciences Societies. Available from: https://www.aaalac.org/about/ag\_guide\_3rd\_ed.pdf Last accessed April 15, 2019. Page 65.
- 4. Beef feedlot systems manual [manual on the Internet]. c2015 Iowa State University Extension and Outreach. Available from https://store.extension.iastate.edu/product/Beef-Feedlot-Systems-Manual Last Accessed April 15, 2019. Page 7.
- 5. Atia A, Edeogu I, Hendrick S, Huennemeyer A, Piorkowski G. Impact of amended feedlot pen surface on cattle health and welfare, environmental and economic sustainability Interim Results. Presented at the Alberta Agriculture and Forestry Manure Management Update 2019 January 2019 in Lethbridge, Alberta.

Feedlot Health
Management Services Ltd.
PO Box 140
Okotoks, Alberta
Canada T1S 2A2

tel: 403 938 5151 fax: 403 938 5175

www.feedlothealth.com

GK Jim DVM · CW Booker DVM MVetSc · BK Wildman DVM · T Perrett BScAgr DVM · RK Fenton DVM · LO Burciaga Robles MVZ MSc PhD · ML May ASc BSc MSc PhD · OC Schunicht BSc DVM · SJ Hannon DVM MVetSc PhD · G Paradis DVM · RE Peterson BSc MSc PhD · EJ Behlke BSc MSc PhD DVM · SL Parr BSc MSc PhD · LE Felix IAZ · DL Johnson BSc MSc DVM · ZD Paddock BSc MSc PhD · BN Warr BSc DVM · RD Rademacher BSc DVM · S van de Pol BEng & Soc DVM · AL Shreck BSc MSc PhD · MJ Quinn BSc MSc PhD · JC Simroth BSc MSc PhD

Page 35 of 44

#### **Site Assessment**

#### TO BE COMPLETED BY ARD STAFF

The purpose of this assessment is to identify missing information in regards to site characteristics in order to support producer decisions. As well it provides an opportunity for operators to increase their awareness and knowledge of facility and management improvements that may benefit their operation.

As part of delivery for the Growing Forward CFO Stewardship program, an on-farm visit will be conducted by Alberta Agriculture and Rural Development (ARD) support staff to discuss Program criteria and collect site information.

Producers will be asked to provide information on their livestock operation focusing on manure production, storage, and spreading. After basic site information is collected, and information gaps identified (if any), the operator may decide to apply for funding assistance for environmental improvement projects through the program.

Operators are encouraged to complete environmental improvements projects that better protect surface and groundwater.

#### KEY MESSAGES:

- 1) ARD STAFF ON SITE FOR INFORMATION COLLECTION ONLY, WILL NOT BE ASSESSING RISK TO THE ENVIRONMENT
- 2) NRCB PERMIT MAY BE REQUIRED FOR CERTAIN PROJECTS FUNDED THROUGHT THIS PROGRAM

PART A - INFORMATION COLLECTION AND REVIEW - Insert copy of client contact form

AO Comment: This page and the following assessment were issued and completed by Alberta Agriculture in 2013 and 2017. These pages are included as information only, as not all of the information is accurate or reflects the current conditions at the site.

Reset Form	10
------------	----

Print Form

	Client Con	tact Report	
Initial Date of Client Contact:	26-Jan-2017	Reported by:	Chris Ullmann, CFO Extension Specialist
Initial Client Contact occurred by:	On-farm Site Visit	Client is a(n):	Growing Forward
Client heard of/or was referred to 0	CFO Extension Specialist by:	ARD Staff	

#### **Client Contact Information**

What are the Client's needs and/or expectations?: (including time frame) CFO site assessment and GF2 assistance

Name:	Kend	dra Donnely			Corpo	rate Name:	Korova F	eeders			
Address:	Вох	65 Acme T0M 0A	<b>10</b>								
City:	Acm	e		Provi	nce: A	lberta		Postal Co	de: T	OM 0A0	
Home:		· · · · · · · · · · · · · · · · · · ·	Business:			Cell:			Fax:		
E-mail:					Ot	her (specify):	:				
MD/Coun	ty:	Kneehill County			L	egal Land Lo	ocation:	NE-27-29-2	6-W4		
Deliveral	bles	and/or service	(s) provide	d: (some are spe	ecific to t	pe of client,	check all	that apply)			
☐ Inform	nation	on AOPA Part 2	Regulatory I	Requirements							
☐ Inform	nation	on other Legislat	tive Requirer	ments (e.g., Wate	er Licensi	ng, Roadside	e Developi	ment, Dead	Dispo	sal, etc.)	
▼ Techr	nical S	Support to applica	nt during NF	CB permit proce	ss						
Techr	nical S	Support to affecte	d party durin	g NRCB permit p	rocess						
Techr	nical S	Support to Municip	pality (e.g., N	IDS calculations,	subdivis	ion inquiries,	etc.)				
Inforn	nation	on how nuisance	e complaints	are dealt with by	AOPA a	nd NRCB					
Mana	geme	nt options to add	ress complia	nce issues							
Techr	- nical F	Review of Municip	al Developm	nent Plan and Lar	nd Use B	ylaw					
Refer	red to	NRCB Inspector	×	Referred to Co	nsultant		×	Referred t	o Oth	er	
Other	(spe	cify):	,	and the state of t							
ls follow-	02.025	7	Г	Yes (directed	to follow	-up question	s below)	Г	No	X	Unknown
				Clie	ent Foll	ow-Up					
Date of fo	ollow-	up:				tations met	? 🗀 Ye	s [	No		Unknown
		unresolved issu	es and if so	what and what	action is	required?					
 	t room	ire CFO Extensi	on Specialis	et'e convicae in t	ho futur	02	Г үе	·	No	X	Unknown
C Othe	989		on Specialis	ara services III (	ine iutur	<b>6</b> 1	1 16	,5	NO	1/	UIRIIOWII

Page 37 of 44

Producer Information – Information that will be provided by the producer if available.					
☐ Copy of permit and permit application					
☐ Air photo or map of site					
☐ Water well reports					
☐ Geotechnical assessments					

#### Water Information – May supplement with Part 2 Technical requirements application

Answer:	(N/	'A if	info	unavai	lable	)
---------	-----	-------	------	--------	-------	---

Water '	Wells			
1)	How many water wells are on the operation?	7		
2)	Are any water wells within 100m of a manure storage facility or collection area?	YES		
	a) If yes, how is the water well(s) protected from manure entering the casing (berms, upgradient, well house)?	Most wells are protected by distance. One well inactive well is located within the area of the proposed pad		
Ground	lwater			
1)	What is the depth to bedrock?	20'	feet	
2)	What is the depth to the uppermost groundwater resource?	25′	feet	
3)	What is the depth to water table?	>10'	feet	
Natura	Springs			
1)	How many springs are on the operation?	0		
2)	Are springs within 100m of a manure storage facility of collection area?	n/a		
Surface	Water			
1)	What is the shortest distance from a manure storage area to a common body of water?	100	meters	
2)	Is the operation > 1 m above the 1:25 year flood level?	Yes		

#### **Soil Information**

1)	Information from previous geotechnical investigation?	Not available, however the county required one in the 90s	
2)	Describe the local topography	Flat to gently undulating	
3)	Describe the quaternary geology (as per Shetson, 1990, ARC)	2a – coarse sediment sand and silt	
4)	Are there noticeable sand/gravel layers from surface to 15 m deep (45 feet)	Yes	
5)	Has a land survey been completed to determine elevation and slope?	YES	Page 38 of 44



#### PART B - MANURE MANAGEMENT SYSTEMS

#### **Solid Manure Management System**

Please list and describe all locations of solid manure collection including pens, pads, barns, and temporary storages sites.

Facility	Age	Prior Expansions	Size (m or ft)	Floor layer or liner type (natural layer, compacted liner, concrete, other)	
Feedlot	98	no	625x525 m	Grandfathered CCL	
reeaioi	30	no	625X525 111	Granajatnerea CCL	
0 5 2 1	11-1		77 71 333		
			and handled thro		
ALTO AND DESCRIPTION OF THE PROPERTY OF THE PR				ld. Currently composting on a	
Temporary site to	be develope	ed as a long-te	rm composting si	te.	
2) Describe t	the protectiv	re layer or liner	rused to protect $\mathfrak g$	groundwater from solid manure	
The pens were co	nstructed us	ing clay from t	he existing catch	pasin and are maintained from a	
The pens were co	nstructed us	ing clay from t	he existing catch		
The pens were co	nstructed us	ing clay from t	he existing catch	pasin and are maintained from a	
The pens were co borrow pit. The qu	nstructed us uality of this	ing clay from t liner is unknov	he existing catchl wn, however pit n	pasin and are maintained from a	
The pens were co borrow pit. The qu 3) Describe a	nstructed us uality of this any problem	ing clay from t liner is unknov s associated w	he existing catch wn, however pit n ith the protective	pasin and are maintained from a naterial appears variable visually.	
The pens were coborrow pit. The quality of the describe and tear market were coborrow pit. The quality of the describe and tear market were compared to the describe and tear market were compared to the describe and tear market were compared to the describe and the described and the describe	nstructed us uality of this any problem iintenance h	ing clay from t liner is unknow s associated w as required mu	he existing catche wn, however pit n ith the protective uch work to main	pasin and are maintained from a naterial appears variable visually.	
The pens were co borrow pit. The qu 3) Describe a	nstructed us uality of this any problem iintenance h	ing clay from t liner is unknow s associated w as required mu	he existing catche wn, however pit n ith the protective uch work to main	pasin and are maintained from a naterial appears variable visually.	
The pens were coborrow pit. The quality of the quality of the pens were coborrow pit. The quality of the grandfatherecoborrow pit. The pens were coborrow pit. The quality of the pens were coborrow pit. The pens were	nstructed us uality of this any problem sintenance h	ing clay from t liner is unknow s associated w as required mu rould meet AOI	he existing catche wn, however pit n ith the protective uch work to main	pasin and are maintained from a naterial appears variable visually.  Iliner or layer for solid manure tain the pen floor. It is not known if	
The pens were coborrow pit. The quality of the quality of the pens were coborrow pit. The quality of the grandfatherecoborrow pit. The pens were coborrow pit. The quality of the pens were coborrow pit. The pens were	nstructed us uality of this any problem sintenance h	ing clay from t liner is unknow s associated w as required mu rould meet AOI	he existing catche wn, however pit n ith the protective uch work to main	pasin and are maintained from a naterial appears variable visually.  Iliner or layer for solid manure tain the pen floor. It is not known if	
The pens were coborrow pit. The quality of the quality of the pens were coborrow pit. The quality of the grand tear mathe grandfathered 4) Are there	nstructed us uality of this any problem sintenance h d pen liner w any challeng	ing clay from t liner is unknown s associated w as required mu rould meet AOI	he existing catcher was, however pit and the protective such work to main PA.	pasin and are maintained from a naterial appears variable visually.  Iliner or layer for solid manure tain the pen floor. It is not known if oure?	
The pens were coborrow pit. The quality of the qual	nstructed us uality of this any problem intenance he pen liner wany challeng	ing clay from to liner is unknown as associated work as required murould meet AOI ges with winter ate with in personal process.	he existing catcher, however pit not not not not not not not not not no	pasin and are maintained from a material appears variable visually.  Interior layer for solid manure tain the pen floor. It is not known if the move to composting.	
The pens were coborrow pit. The quality of the qual	nstructed us uality of this any problem intenance he pen liner wany challeng	ing clay from to liner is unknown as associated work as required murould meet AOI ges with winter ate with in personal process.	he existing catcher, however pit not not not not not not not not not no	pasin and are maintained from a material appears variable visually.  Interior layer for solid manure tain the pen floor. It is not known if the move to composting.	
The pens were coborrow pit. The quality of the qual	nstructed us uality of this any problem intenance he pen liner wany challeng	ing clay from to liner is unknown as associated work as required murould meet AOI ges with winter ate with in personal process.	he existing catcher, however pit not not not not not not not not not no	pasin and are maintained from a naterial appears variable visually.  Iliner or layer for solid manure tain the pen floor. It is not known if oure?	
The pens were coborrow pit. The quality of the qual	nstructed us uality of this any problem intenance he pen liner wany challenge pen deterior o desired to	ing clay from to liner is unknown as associated we as required murould meet AOI ges with winter ate with in per reduce volume	he existing catcher, however pit not not not not not not not not not no	pasin and are maintained from a material appears variable visually.  Interior layer for solid manure tain the pen floor. It is not known if the move to composting.	
The pens were coborrow pit. The quality of the quality of the quality of the quality of the grandfathered with the grandfathered and the grandfathered conditions in the Composting is also	nstructed us uality of this any problem intenance had pen liner was any challenge pen deterior o desired to ment (example)	ing clay from to liner is unknown as associated we as required murould meet AOI ges with winter ate with in per reduce volume	he existing catcher, however pit not not not not not not not not not no	pasin and are maintained from a naterial appears variable visually.  Iliner or layer for solid manure tain the pen floor. It is not known if the move to composting.  In the move to composting the feedlood of the feedlood o	
The pens were coborrow pit. The quality of the qual	nstructed us uality of this any problem intenance he pen liner was any challenged to desired to ment (example)	ing clay from to liner is unknown as associated we as required murould meet AOI ges with winter ate with in per reduce volume	he existing catcher, however pit not not not not not not not not not no	pasin and are maintained from a naterial appears variable visually.  Iliner or layer for solid manure tain the pen floor. It is not known if the move to composting.  Induct moved further from the feedlor.	
The pens were coborrow pit. The quality of the quality of the pens were coborrow pit. The quality of the qualit	nstructed us uality of this any problem intenance he pen liner was any challenged to desired to ment (example)	ing clay from to liner is unknown as associated we as required murould meet AOI ges with winter ate with in per reduce volume	he existing catcher, however pit not not not not not not not not not no	pasin and are maintained from a material appears variable visually.  Iliner or layer for solid manure tain the pen floor. It is not known if the move to composting.  In the moved further from the feedlown in the feedlown in the moved further from the feedlown in the fee	

(Will provide more detail on what we are looking for in the responses.)

Page 40 of 44

#### **Liquid Manure Management System**

**Facility** 

Please list and describe all locations of liquid manure collection including pits, barns, slurry storages and earthen manure storage sites.

Size (m or ft)

Floor layer or liner type

**Prior** 

Age

	Expansions	(natural layer, compacted liner, concrete, other)
		<del>Concrete, other)</del>
1) Describe how ligh	uid manura is stored and	handled throughout the year?
1) Describe now nqu	<del>lla manure is storeu anu</del>	-nandled throughout the year?
2) Estimated liquid	manure production?	
Z/ Estimated liquid	Harrare production.	
3) Describe the prot	ective layer or liner used	d to protect groundwater from liquid manure
4) Describe any pro	plems associated with th	e protective liner or layer for liquid manure
White SALICE Report And SALICE REPORT AND ADDRESS OF THE SALICE REPORT ADDRESS OF THE SALICE REPORT AND ADDRESS OF THE SALICE REPORT ADDRESS OF THE SALICE	170000 CT 17000 CT 17	
	ŭ	III
5) Are there any cha	allenges with winter hand	aling of manure?
Areas of Improvement (e	ACCORDANCE IN CONTROL OF THE SECOND S	Missing Information
capacity, location, EMS m	<del>ianagement)</del>	
8'		

Page 41 of 44

#### **Surface Water Management System**

Please list and describe all surface water control systems used to manage manure run-on and runoff from manure storage areas including: berms and ditches, catch basins, and filter areas.

Facility	Age	Prior Expansions	Size (m or ft)	Floor layer or liner type (natural layer, compacted liner, concrete, other)
Catchbasin	98	no	300 x 30 m	Compacted clay

1) Describe how surface water run-on into the CFO area is managed					
Roads and berms direct clean water out of the pens.					
2) Does the CFO area have positive site drainag	e? Explain any challenges.				
Yes.					
3) Describe how <b>runoff</b> from the CFO area is ma	anaged?				
Well maintained drainage system directs run-off into	9 .				
indicated that a volume of 1.3 million gallons was rec					
indicated that it was constructed larger due to the need for clay to construct the feedlot					
4) If a catch basin is used to control runoff from a manure storage area, is it sized					
appropriately? How is the catch basin managed?  Yes, the catch basin is oversized.					
res, the catch pasin is oversized.					
5) Describe how common bodies of water are p	rotected from run-off?				
CBW are protected from run-off by a well designed and well maintained run-on run-off control					
system					
Areas of Improvement (example run on, runoff,	Missing Information				
runoff facility mmgt, pen improvements)	7				
None					
B					
	11				

#### **Questions for producers**

Copy of Assessment Completion letter to be completed and attached.

One copy of site assessment and completion letter to be kept on file and one copy to be given to applicant.

Page 43 of 44



13-Feb-17

Korova Feeders Attention Kendra Donnelly Box 65 Acme, Alberta, T0M 0A0

Dear Kendra:

#### Re: Completed site assessment of your confined feeding operation

This letter verifies that I completed the *CFO site assessment checklist* with you on 26-Jan-17. Be sure to save this letter for future reference, as it serves as your record of the completion and is required if you pursue funding under the Growing Forward 2 – CFO Stewardship Program. A duplicate will be maintained on file with Alberta Agriculture and Rural Development until Growing Forward 2 expires on March 31, 2018.

The completion of this CFO site assessment checklist indicates that together we:

- ✓ noted the site characteristics of your livestock facility and discussed how you currently manage manure and run-off from the facility;
- ✓ identified additional information that you may need before making decisions about future improvements to your operation;
- ✓ discussed the environmental and operational concerns you have regarding your operation and some possible solutions, including the opportunities available through Growing Forward 2; and
- ✓ explained the permitting and authorization process of the Natural Resources Conservation Board (NRCB), and how it might be involved in any future modifications or improvements you may make on your operation.

Please consider visiting <a href="www.agriculture.alberta.ca/aopa">www.agriculture.alberta.ca/aopa</a> as a source of information related to environmentally responsible livestock operations, manure management and the Agricultural Operation Practices Act (AOPA).

And, if there is any way I can assist you further, please do not hesitate to contact me.

Sincerely,

Chris Ullmann

CFO Extension Specialist

Alberta Agriculture and Rural Development

403 755 1475

Chris.Ullmann@gov.ab.ca