

## R. Allan Freeze

Department of Geological Sciences University of British Columbia Vancouver, British Columbia

## John A. Cherry

Department of Earth Sciences University of Waterloo Waterloo, Ontario

# GROUNDWATER

PRENTICE HALL, Englewood Cliffs, NJ 07632

Library of Congress Cataloging in Publication Data

FREEZE, R ALLAN. Groundwater.

Bibliography: p.
Includes index.
1. Water, Underground. I. Cherry, John A., joint author. II. Title.
GB1003.2.F73 551.4'98 78-25796
ISBN 0-13-365312-9

Editorial/production supervision by Cathy Brenn/Kim McNeily Interior design by Chris Gadekar Manufacturing buyer: Harry Baisley Chapter logos: Peter Russell

© 1979 by Prentice Hall, Inc. Upper Saddle River, NJ 07458


All rights reserved. No part of this book may be reproduced in any form or by any means without permission in writing from the publisher.

Printed in the United States of America

33 32

P-21E53E-E1-0 NBZI

Prentice-Hall International (UK) Limited, London
Prentice-Hall of Australia Pty. Limited, Sydney
Prentice-Hall of Canada, Inc., Toronto
Prentice-Hall Hispanoamericana, S. A., Mexico
Prentice-Hall of India Private Limited, New Delhi
Prentice-Hall of Japan, Inc., Tokyo
Pearson Education Asia Pte. Ltd., Singapore
Editora Prentice-Hall do Brasil, Ltda., Rio de Janeiro



Preface xv

### 1 Introduction 1

1.1 Groundwater, the Earth, and Man 2

GROUNDWATER AND THE HYDROLOGIC CYCLE 3
GROUNDWATER AS A RESOURCE 6
GROUNDWATER CONTAMINATION 8
GROUNDWATER AS A GEOTECHNICAL PROBLEM 9
GROUNDWATER AND GEOLOGIC PROCESSES 10

- 1.2 The Scientific Foundations for the Study of Groundwater 10
- 1.3 The Technical Foundations for the Development of Groundwater Resources 12

### 2 Physical Properties and Principles 14

- 2.1 Darcy's Law 15
- 2.2 Hydraulic Head and Fluid Potential 18

HUBBERT'S ANALYSIS OF THE FLUID POTENTIAL 18
DIMENSIONS AND UNITS 22
PIEZOMETERS AND PIEZOMETER NESTS 23
COUPLED FLOW 25

- 2.3 Hydraulic Conductivity and Permeability 26
- 2.4 Heterogeneity and Anisotropy of Hydraulic Conductivity 30

HOMOGENEITY AND HETEROGENEITY 30
ISOTROPY AND ANISOTROPY 32
DARCY'S LAW IN THREE DIMENSIONS 34
HYDRAULIC CONDUCTIVITY ELLIPSOID 35

- 2.5 Porosity and Void Ratio 36
- 2.6 Unsaturated Flow and the Water Table 38

MOISTURE CONTENT 39
WATER TABLE 39
NEGATIVE PRESSURE HEADS AND TENSIOMETERS 39
NEGATIVE PRESSURE HEADS AND TENSIOMETERS 39
NEGATIVE PRESSURE HEADS AND TENSIOM-SATURATED HYDRAULIC PARAMETERS 41
CHARACTERISTIC CURVES OF THE UNSATURATED HYDRAULIC PARAMETERS 41
SATURATED, UNSATURATED, AND TENSIOM-SATURATED ZONES 44
PERCHED AND INVERTED WATER TABLES 45
MULTIPHASE FLOW 45

2.7 Aquifers and Aquitards 47

AQUIFERS, AQUITARDS, AND AQUICLUDES 47
CONFINED AND UNCONFINED AQUIFERS 48
POTENTIOMETRIC SURFACE 49

- 2.8 Steady-State Flow and Transient Flow 49
- 2.9 Compressibility and Effective Stress 51

COMPRESSIBILITY OF WATER 51

EFFECTIVE STRESS 52

COMPRESSIBILITY OF A POROUS MEDIUM 54

AQUIFER COMPRESSIBILITY 56

EFFECTIVE STRESS IN THE UNSATURATED ZONE 57

2.10 Transmissivity and Storativity 58

SPECIFIC STORAGE 58
TRANSMISSIVITY AND STORATIVITY OF A CONFINED AQUIFER 59
TRANSMISSIVITY AND SPECIFIC YIELD IN UNCONFINED AQUIFERS 61
STORAGE IN THE UNSATURATED ZONE 62

2.11 Equations of Groundwater Flow 63

STEADY-STATE SATURATED FLOW 63 TRANSIENT SATURATED FLOW 64 TRANSIENT UNSATURATED FLOW 66 BOUNDARY-VALUE PROBLEMS 67

2.12 Limitations of the Darcian Approach 69

DARCIAN CONTINUUM AND REPRESENTATIVE ELEMENTARY VOLUME 69
SPECIFIC DISCHARGE, MACROSCOPIC VELOCITY, AND MICROSCOPIC
VELOCITY 70
UPPER AND LOWER LIMITS OF DARCY'S LAW 72
FLOW IN FRACTURED ROCKS 73

2.13 Hydrodynamic Dispersion 75

## 3 Chemical Properties and Principles 80

3.1 Groundwater and Its Chemical Constituents 82

WATER AND ELECTROLYTES 82
ORGANIC CONSTITUENTS 86
DISSOLVED GASES 86
CONCENTRATION UNITS 87

3.2 Chemical Equilibrium 89

THE LAW OF MASS ACTION 89
ACTIVITY COEFFICIENTS 90

EQUILIBRIUM AND FREE ENERGY 90 DISSOLVED GASES 95

3.3 Association and Dissociation of Dissolved Species 96

THE ELECTRONEUTRALITY CONDITION 96
DISSOCIATION AND ACTIVITY OF WATER 97
POLYPROTIC ACIDS 98
ION COMPLEXES 100
CALCULATION OF DISSOLVED SPECIES 101

- 3.4 Effects of Concentration Gradients 103
- 3.5 Mineral Dissolution and Solubility 106

SOLUBILITY AND THE EQUILIBRIUM CONSTANT 106
EFFECT OF IONIC STRENGTH 107
THE CARBONATE SYSTEM 108
THE COMMON-ION EFFECT 112
DISEQUILIBRIUM AND THE SATURATION INDEX 112

3.6 Oxidation and Reduction Processes 114

OXIDATION STATES AND REDOX REACTIONS 114
CONSUMPTION OF OXYGEN AND ORGANIC MATTER 117
EQUILIBRIUM REDOX CONDITIONS 119
MICROBIOLOGICAL FACTORS 121
pE—pH DIAGRAMS 123

3.7 Ion Exchange and Adsorption 127

MECHANISMS 127 CATION EXCHANGE CAPACITY 128 MASS-ACTION EQUATIONS 129

3.8 Environmental Isotopes 134

CARBON-14 134 TRITIUM 136 OXYGEN AND DEUTERIUM 137

3.9 Field Measurement of Index Parameters 139

#### 4 Groundwater Geology 144

- 4.1 Lithology, Stratigraphy, and Structure 145
- 4.2 Fluvial Deposits 147
- 4.3 Aeolian Deposits 149
- 4.4 Glacial Deposits 149
- 4.5 Sedimentary Rocks 152

SANDSTONE 152 CARBONATE ROCK 154 COAL 157 SHALE 158

- 4.6 Igneous and Metamorphic Rocks 158
- 4.7 Permafrost 163



5.1 Flow Nets by Graphical Construction 168

HOMOGENEOUS, ISOTROPIC SYSTEMS 168 HETEROGENEOUS SYSTEMS AND THE TANGENT LAW 172 ANISOTROPIC SYSTEMS AND THE TRANSFORMED SECTION 174

5.2 Flow Nets by Analog Simulation 178

CONDUCTIVE-PAPER ANALOGS 179 RESISTANCE NETWORK ANALOGS 180

- 5.3 Flow Nets by Numerical Simulation 181
- 5.4 Saturated-Unsaturated Flow Nets 185
- 5.5 The Seepage Face and Dupuit Flow 186

SEEPAGE FACE, EXIT POINT, AND FREE SURFACE 186 DUPUIT-FORCHHEIMER THEORY OF FREE-SURFACE FLOW 188

## 6 Groundwater and the Hydrologic Cycle 192

6.1 Steady-State Regional Groundwater Flow 193

RECHARGE AREAS, DISCHARGE AREAS, AND GROUNDWATER DIVIDES 193 EFFECT OF TOPOGRAPHY ON REGIONAL FLOW SYSTEMS 195 EFFECT OF GEOLOGY ON REGIONAL FLOW SYSTEMS 197 FLOWING ARTESIAN WELLS 199 FLOW-SYSTEM MAPPING 200

6.2 Steady-State Hydrologic Budgets 203

QUANTITATIVE INTERPRETATION OF REGIONAL FLOW SYSTEMS 203 GROUNDWATER RECHARGE AND DISCHARGE AS COMPONENTS OF A HYDROLOGIC BUDGET 205

- 6.3 Transient Regional Groundwater Flow 208
- 6.4 Infiltration and Groundwater Recharge 211

THE THEORY OF INFILTRATION 211 MEASUREMENTS OF FIELD SITES 215

6.5 Hillslope Hydrology and Streamflow Generation 217 OVERLAND FLOW 218

SUBSURFACE STORMFLOW 219 CHEMICAL AND ISOTOPIC INDICATORS 221

- 6.6 Baseflow Recession and Bank Storage 225
- 6.7 Groundwater-Lake Interactions 226
- 6.8 Fluctuations in Groundwater Levels 229

EVAPOTRANSPIRATION AND PHREATOPHYTIC CONSUMPTION 231 EVAFOURANSPIRATION AND CONTROL OF THE RECHARGE 231 EXTERNAL LOADS 234 TIME LAG IN PIEZOMETERS 234



## 7 Chemical Evolution of Natural Groundwater 237

7.1 Hydrochemical Sequences and Facies 238

CHEMISTRY OF PRECIPITATION 238 CARBON DIOXIDE IN THE SOIL ZONE 240 MAJOR-ION EVOLUTION SEQUENCE 241 ELECTROCHEMICAL EVOLUTION SEQUENCE 244

- 7.2 Graphical Methods and Hydrochemical Facies 247
- 7.3 Groundwater in Carbonate Terrain 254

OPEN-SYSTEM DISSOLUTION 254 CLOSED-SYSTEM CONDITIONS 256 INCONGRUENT DISSOLUTION 257 OTHER FACTORS 259 INTERPRETATION OF CHEMICAL ANALYSES 261

7.4 Groundwater in Crystalline Rocks 268

THEORETICAL CONSIDERATIONS 269 LABORATORY EXPERIMENTS 273 INTERPRETATION OF FIELD DATA 275

7.5 Groundwater in Complex Sedimentary Systems 279

ORDER OF ENCOUNTER 280 WATER COMPOSITION IN GLACIAL DEPOSITS 284 GROUNDWATER IN STRATIFIED SEDIMENTARY ROCKS 286

- 7.6 Geochemical Interpretation of <sup>14</sup>C Dates 290
- 7.7 Membrane Effects in Deep Sedimentary Basins 292
- Process Rates and Molecular Diffusion 295

### 8 Groundwater Resource Evaluation 303

8.1 Development of Groundwater Resources 304

EXPLORATION, EVALUATION, AND EXPLOITATION 304 WELL YIELD, AQUIFER YIELD, AND BASIN YIELD 305

8.2 Exploration for Aquifers 306

SURFACE GEOLOGICAL METHODS 306 SUBSURFACE GEOLOGICAL METHODS 307 SURFACE GEOPHYSICAL METHODS 308 SUBSURFACE GEOPHYSICAL METHODS 309 DRILLING AND INSTALLATION OF WELLS AND PIEZOMETERS 312

8.3 The Response of Ideal Aquifers to Pumping 314

RADIAL FLOW TO A WELL 315 THE THEIS SOLUTION 317 LEAKY AQUIFERS 320 UNCONFINED AQUIFERS 324 MULTIPLE-WELL SYSTEMS, STEPPED PUMPING RATES, WELL RECOVERY. AND PARTIAL PENETRATION 327 BOUNDED AQUIFERS 330 THE RESPONSE OF IDEAL AQUITARDS 332 THE REAL WORLD 334

8.4 Measurement of Parameters: Laboratory Tests 335

HYDRAULIC CONDUCTIVITY 335
POROSITY 337
COMPRESSIBILITY 337
UNSATURATED CHARACTERISTIC CURVES 339

- 8.5 Measurement of Parameters: Piezometer Tests 339
- 8.6 Measurement of Parameters: Pumping Tests 343

  LOG-LOG TYPE-CURVE MATCHING 343

  SEMILOG PLOTS 347

  ADVANTAGES AND DISADVANTAGES OF PUMPING TESTS 349
- 8.7 Estimation of Saturated Hydraulic Conductivity 350
- 8.8 Prediction of Aquifer Yield by Numerical Simulation 352
  FINITE-DIFFERENCE METHODS 352

FINITE-DIFFERENCE WILLIAMS 356
FINITE-ELEMENT METHODS 356
MODEL CALIBRATION AND THE INVERSE PROBLEM 356

8.9 Prediction of Aquifer Yield by Analog Simulation 359

ANALOGY BETWEEN ELECTRICAL FLOW AND GROUNDWATER FLOW 360
RESISTANCE-CAPACITANCE NETWORK 361
COMPARISON OF ANALOG AND DIGITAL SIMULATION 363

8.10 Basin Yield 364

SAFE YIELD AND OPTIMAL YIELD OF A GROUNDWATER BASIN 364 TRANSIENT HYDROLOGIC BUDGETS AND BASIN YIELD 365

- 8.11 Artificial Recharge and Induced Infiltration 367
- 8.12 Land Subsidence 370

MECHANISM OF LAND SUBSIDENCE 370
FIELD MEASUREMENT OF LAND SUBSIDENCE 373

8.13 Seawater Intrusion 375

#### 9 Groundwater Contamination 383

- 9.1 Water Quality Standards 385
- 9.2 Transport Processes 388

NONREACTIVE CONSTITUENTS IN HOMOGENEOUS MEDIA 389
NONREACTIVE CONSTITUENTS IN HETEROGENEOUS MEDIA 397
TRANSPORT OF REACTIVE CONSTITUENTS 402
TRANSPORT IN FRACTURED MEDIA 408

9.3 Hydrochemical Behavior of Contaminants 413

NITROGEN 413
TRACE METALS 415
TRACE NONMETALS 420
ORGANIC SUBSTANCES 424

9.4 Measurement of Parameters 426

VELOCITY DETERMINATION 426 DISPERSIVITY 430 CHEMICAL PARTITIONING 432

9.5 Sources of Contamination 434

LAND DISPOSAL OF SOLID WASTES 434 SEWAGE DISPOSAL ON LAND 439 AGRICULTURAL ACTIVITIES 442
PETROLEUM LEAKAGE AND SPILLS 444
DISPOSAL OF RADIOACTIVE WASTE 447
DEEP-WELL DISPOSAL OF LIQUID WASTES 454
OTHER SOURCES 456

#### 1 Groundwater and Geotechnical Problems 463

10.1 Pore Pressures, Landslides, and Slope Stability 464

MOHR-COULOMB FAILURE THEORY 465
LIMIT EQUILIBRIUM METHODS OF SLOPE STABILITY ANALYSIS 467
EFFECT OF GROUNDWATER CONDITIONS ON SLOPE STABILITY IN SOILS 470
EFFECT OF GROUNDWATER CONDITIONS ON SLOPE STABILITY IN ROCK 472

10.2 Groundwater and Dams 475

TYPES OF DAMS AND DAM FAILURES 476
SEEPAGE UNDER CONCRETE DAMS 477
GROUTING AND DRAINAGE OF DAM FOUNDATIONS 479
STEADY-STATE SEEPAGE THROUGH EARTH DAMS 481
TRANSIENT SEEPAGE THROUGH EARTH DAMS 483
HYDROGEOLOGIC IMPACT OF RESERVOIRS 485

10.3 Groundwater Inflows Into Tunnels 487

A TUNNEL AS A STEADY-STATE OR TRANSIENT DRAIN 488
HYDROGEOLOGIC HAZARDS OF TUNNELING 489
PREDICTIVE ANALYSIS OF GROUNDWATER INFLOWS INTO TUNNELS 490

10.4 Groundwater Inflows Into Excavations 491

DRAINAGE AND DEWATERING OF EXCAVATIONS 492
PREDICTIVE ANALYSIS OF GROUNDWATER INFLOWS INTO EXCAVATIONS 494

#### 11 Groundwater and Geologic Processes 497

11.1 Groundwater and Structural Geology 498

HUBBERT-RUBEY THEORY OF OVERTHRUST FAULTING 498 EARTHQUAKE PREDICTION AND CONTROL 500

11.2 Groundwater and Petroleum 502

MIGRATION AND ACCUMULATION OF PETROLEUM 503
HYDRODYNAMIC ENTRAPMENT OF PETROLEUM 504
REGIONAL FLOW SYSTEMS AND PETROLEUM ACCUMULATIONS 506
IMPLICATIONS FOR PETROLEUM EXPLORATION 507

11.3 Groundwater and Thermal Processes 507

THERMAL REGIMES IN NATURAL GROUNDWATER FLOW SYSTEMS 508 GEOTHERMAL SYSTEMS 510 PLUTON EMPLACEMENT 512

11.4 Groundwater and Geomorphology 513

KARST AND CAVES 513
NATURAL SLOPE DEVELOPMENT 515
FLUVIAL PROCESSES 516
GLACIAL PROCESSES 517

## 11.5 Groundwater and Economic Mineralization 519 GENESIS OF ECONOMIC MINERAL DEPOSITS 519

GENESIS OF ECONOMIC MINERAL DEFOSITS 313
IMPLICATIONS FOR GEOCHEMICAL EXPLORATION 521

Contents


## Appendices 525

- I Elements of Fluid Mechanics 526
  II Equation of Flow for Transient Flow Through Deforming Saturated Media 531
- III Example of an Analytical Solution to a Boundary-Value Problem 534
- Debye-Hückel Equation and Kielland Table for Ion-Activity Coefficients 536
- V Complementary Error Function (erfc) 539
- VI Development of Finite-Difference Equation for Steady-State Flow in a Homogeneous, Isotropic Medium 540
- VII Toth's Analytical Solution for Regional Groundwater Flow 542
- VIII Numerical Solution of the Boundary-Value Problem Representing
  One-Dimensional Infiltration Above a Recharging Groundwater Flow System 544
- IX Development of Finite-Difference Equation for Transient Flow in a Heterogeneous, Anisotropic, Horizontal, Confined Aquifer 546
- X Derivation of the Advection-Dispersion Equation for Solute Transport in Saturated Porous Media 549


References 555

Index 589





Physical Properties and Principles



#### 2.1 Darcy's Law

The birth of groundwater hydrology as a quantitative science can be traced to the year 1856. It was in that year that a French hydraulic engineer named Henry Darcy published his report on the water supply of the city of Dijon, France. In the report Darcy described a laboratory experiment that he had carried out to analyze the flow of water through sands. The results of his experiment can be generalized into the empirical law that now bears his name.

Consider an experimental apparatus like that shown in Figure 2.1. A circular cylinder of cross section A is filled with sand, stoppered at each end, and outfitted with inflow and outflow tubes and a pair of manometers. Water is introduced into the cylinder and allowed to flow through it until such time as all the pores are filled with water and the inflow rate Q is equal to the outflow rate. If we set an arbitrary datum at elevation z=0, the elevations of the manometer intakes are

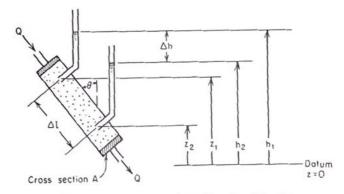


Figure 2.1 Experimental apparatus for the illustration of Darcy's law.



17

 $z_1$  and  $z_2$  and the elevations of the fluid levels are  $h_1$  and  $h_2$ . The distance between the manometer intakes is  $\Delta l$ . We will define v, the specific discharge through the cylinder, as

$$v = \frac{Q}{A} \tag{2.1}$$

If the dimensions of Q are  $[L^3/T]$  and those of A are  $[L^2]$ , v has the dimensions of a velocity [L/T].

The experiments carried out by Darcy showed that v is directly proportional to  $h_1 - h_2$  when  $\Delta l$  is held constant, and inversely proportional to  $\Delta l$  when  $h_1 - h_2$ is held constant. If we define  $\Delta h = h_2 - h_1$  (an arbitrary sign convention that will stand us in good stead in later developments), we have  $v \propto -\Delta h$  and  $v \propto 1/\Delta l$ . Darcy's law can now be written as

$$v = -K\frac{\Delta h}{\Delta l} \tag{2.2}$$

or, in differential form,

$$v = -K\frac{dh}{dl} \tag{2.3}$$

In Eq. (2.3), h is called the hydraulic head and dh/dl is the hydraulic gradient. K is a constant of proportionality. It must be a property of the soil in the cylinder. for were we to hold the hydraulic gradient constant, the specific discharge would surely be larger for some soils than for others. In other words, if dh/dl is held constant,  $v \propto K$ . The parameter K is known as the hydraulic conductivity. It has high values for sand and gravel and low values for clay and most rocks. Since  $\Delta h$ and  $\Delta l$  both have units of length [L], a quick dimensional analysis of Eq. (2.2) shows that K has the dimensions of a velocity [L/T]. In Section 2.3, we will show that K is a function not only of the media, but also of the fluid flowing through it.

An alternative form of Darcy's law can be obtained by substituting Eq. (2.1) in Eq. (2.3) to yield

$$Q = -K\frac{dh}{dl}A\tag{2.4}$$

This is sometimes compacted even further into the form

$$Q = -KiA \tag{2.5}$$

where i is the hydraulic gradient.

Darcy's law is valid for groundwater flow in any direction in space. With regard to Figure 2.1 and Eq. (2.3), if the hydraulic gradient dh/dl and the hydraulic conductivity K are held constant, v is independent of the angle  $\theta$ . This is true even for  $\theta$  values greater than 90° when the flow is being forced up through the cylinder

We have noted that the specific discharge v has the dimensions of a velocity. or flux. For this reason it is sometimes known as the Darcy velocity or Darcy flux. The specific discharge is a macroscopic concept and it is easily measured. It must be clearly differentiated from the microscopic velocities associated with the actual paths of individual particles of water as they wind their way through the grains of sand (Figure 2.2). The microscopic velocities are real, but they are probably impossible to measure. In the remainder of the chapter we will work exclusively with concepts of flow on a macroscopic scale. Despíte its dimensions we will not refer to v as a velocity; rather we will utilize the more correct term, specific discharge.



Figure 2.2 Macroscopic and microscopic concepts of groundwater flow.

This last paragraph may appear innocuous, but it announces a decision of fundamental importance. When we decide to analyze groundwater flow with the Darcian approach, it means, in effect, that we are going to replace the actual ensemble of sand grains (or clay particles or rock fragments) that make up the porous medium by a representative continuum for which we can define macroscopic parameters, such as the hydraulic conductivity, and utilize macroscopic laws, such as Darcy's law, to provide macroscopically averaged descriptions of the microscopic behavior. This is a conceptually simple and logical step to take, but it rests on some knotty theoretical foundations. Bear (1972), in his advanced text on porous-media flow, discusses these foundations in detail. In Section 2.12, we will further explore the interrelationships between the microscopic and macroscopic descriptions of groundwater flow.

Darcy's law is an empirical law. It rests only on experimental evidence. Many attempts have been made to derive Darcy's law from more fundamental physical laws, and Bear (1972) also reviews these studies in some detail. The most successful approaches attempt to apply the Navier-Stokes equations, which are widely known in the study of fluid mechanics, to the flow of water through the pore channels of idealized conceptual models of porous media. Hubbert (1956) and Irmay (1958) were apparently the earliest to attempt this exercise.

This text will provide ample evidence of the fundamental importance of Darcy's law in the analysis of groundwater flow, but it is worth noting here that it is equally important in many other applications of porous-media flow. It describes the flow of soil moisture and is used by soil physicists, agricultural engineers, and soil mechanics specialists. It describes the flow of oil and gas in deep geological formations and is used by petroleum reservoir analysts. It is used in the design of filters by chemical engineers and in the design of porous ceramics by materials scientists. It has even been used by bioscientists to describe the flow of bodily fluids across porous membranes in the body.

Darcy's law is a powerful empirical law and its components deserve our more careful attention. The next two sections provide a more detailed look at the physical significance of the hydraulic head h and the hydraulic conductivity K.

#### 2.2 Hydraulic Head and Fluid Potential

The analysis of a physical process that involves flow usually requires the recognition of a potential gradient. For example, it is known that heat flows through solids from higher temperatures toward lower and that electrical current flows through electrical circuits from higher voltages toward lower. For these processes, the temperature and the voltage are potential quantities, and the rates of flow of heat and electricity are proportional to these potential gradients. Our task is to determine the potential gradient that controls the flow of water through porous media.

Fortunately, this question has been carefully considered by Hubbert in his classical treatise on groundwater flow (Hubbert, 1940). In the first part of this section we will review his concepts and derivations.

#### Hubbert's Analysis of the Fluid Potential

Hubbert (1940) defines potential as "a physical quantity, capable of measurement at every point in a flow system, whose properties are such that flow always occurs from regions in which the quantity has higher values to those in which it has lower, regardless of the direction in space" (p. 794). In the Darcy experiment (Figure 2.1) the hydraulic head h, indicated by the water levels in the manometers, would appear to satisfy the definition, but as Hubbert points out, "to adopt it empirically without further investigation would be like reading the length of the mercury column of a thermometer without knowing that temperature was the physical quantity being indicated" (p. 795).

Two obvious possibilities for the potential quantity are elevation and fluid pressure. If the Darcy apparatus (Figure 2.1) were set up with the cylinder vertical  $(\theta = 0)$ , flow would certainly occur down through the cylinder (from high elevation to low) in response to gravity. On the other hand, if the cylinder were placed in a horizontal position ( $\theta = 90^{\circ}$ ) so that gravity played no role, flow could presumably be induced by increasing the pressure at one end and decreasing it at the other. Individually, neither elevation nor pressure are adequate potentials, but we certainly have reason to expect them to be components of the total potential quantity.

It will come as no surprise to those who have been exposed to potential concepts in elementary physics or fluid mechanics that the best way to search out our quarry is to examine the energy relationships during the flow process. In fact, the classical definition of potential as it is usually presented by mathematicians and physicists is in terms of the work done during the flow process; and the work done in moving a unit mass of fluid between any two points in a flow system is a measure of the energy loss of the unit mass.

Fluid flow through porous media is a mechanical process. The forces driving the fluid forward must overcome the frictional forces set up between the moving